# Contributors

Stourbridge (England). Borough Council.

# **Publication/Creation**

1963

# **Persistent URL**

https://wellcomecollection.org/works/qncf3sqd

# License and attribution

You have permission to make copies of this work under a Creative Commons, Attribution license.

This licence permits unrestricted use, distribution, and reproduction in any medium, provided the original author and source are credited. See the Legal Code for further information.


Image source should be attributed as specified in the full catalogue record. If no source is given the image should be attributed to Wellcome Collection.



Wellcome Collection 183 Euston Road London NW1 2BE UK T +44 (0)20 7611 8722 E library@wellcomecollection.org https://wellcomecollection.org



# BOROUGH OF STOURBRIDGE



# ANNUAL REPORT

ON THE WORK OF THE


# PUBLIC HEALTH DEPARTMENT

FOR THE YEAR

1963



PUBLIC HEALTH DEPARTMENT, COUNCIL HOUSE, STOURBRIDGE Library






# BOROUGH OF STOURBRIDGE

REPORT

ON THE WORK OF THE PUELIC HEALTH DEPARTMENT FOR THE YEAR

1963



## BOROUGH OF STOURBRIDGE

#### Mayor

Councillor H. Hardwick, J.P.

# Deputy Mayor

#### Alderman J. Griffiths

#### PUBLIC HEALTH COMMITTEE

# Chairman

Councillor J.W. Beasley

Alderman W.P. DrewCouncillor E.J. Broughton, J.P.,C.C.Alderman J.A. Gauden, C.A.Councillor A. AllportAlderman E.W.L. TyeCouncillor J.A.H. EdmondsAlderman H.P. Jones, O.B.E.,J.P.,C.C.Councillor D.A. McHaleCouncillor C.J. AstonCouncillor A.R. Walters

## Medical Officer of Health

C.W.J. Hingston, M.R.C.S., L.R.C.P., D.P.H., D.T.M.&H.

# Deputy Medical Officer of Health

J. Twomey, M.B., B.ch., B.A.O., D.F.H., D.T.M.&H. (from 14th August, 1963)

Chief Public Health Inspector, also Inspector under Fetroleum and Shops Acts

A.E.K. Kent, A.R.S.H., M.A.P.H.I., Cert.S.I.B.

## Deputy Chief Public Health Inspector

J.W. Billingham, M.A.P.H.I., Cert.S.I.B.

#### Additional Public Health Inspectors

G.H. Stone, M.A.P.H.I., Cert.S.I.B.
 R.L. Cooke, M.A.P.H.I., Cert.S.I.B.

## Pupil Public Health Inspectors

J.G. Hunt R.L. Nooms (from 29th July, 1963)

# Clerical Staff

K. Fosbrooke (Chief Clerk) (from 1st March, 1963) A. Powell (Chief Clerk) (retired 21st April, 1963) Mrs. A.J. Cartwright Miss E.M. Forter

#### Rodent Officer

G.H. Corbett


Certificated Meat and Food Inspector

...

文

文

×.



## ANNUAL REPORT of the MEDICAL OFFICER OF HEALTH for 1963

To The Mayor, Aldermen and Councillors of The Borough of Stourbridge.

Mr. Mayor and Gentlemen,

I have the honour to present my Annual Report for the year 1963 and would draw your attention to the following points:-

## 1. Infectious Diseases

(a) Measles

We expected 1963 to show a high figure after only 6 cases in 1962. A figure of 864 confirms this. This alternate year periodicity will no doubt continue until a suitable vaccine is produced. Efforts so far to produce one have not been very successful, but a good vaccine would be welcome in order to protect very young children in whom the disease may be serious. It is interesting to note that since the war this periodicity is modified in Stourbridge every 6th year to some extent when instead of a small number of expected cases the number is reasonably high. This may be explained by a failure of the disease to fall off early in the new year, cases being reported well into April and May. This happened in 1946, 1952, and 1958, and 191 cases in 1964 at the time of writing this report indicates this has happened again. I am happy to report no deaths from this disease during 1963.

#### (b) Dysentery and Food Poisoning Cases

Cases amount to 10 in number compared with 16 last year. Of the 9 dysentery cases 4 were of proved Sonné origin and occurred in children under 2 years of age, a further 2 unconfirmed cases occurred in older children. These 6 were all treated at Hayley Green Hospital. The remaining cases were adults and no organism was isolated, nor was it felt necessary to treat them in Hospital.

# (c) Infantile Gastro-Enteritis

From Hospital records at Hayley Green, 15 cases of Gastro-Enteritis occurred in children under 20 months of age, normally resident in this Borough, and of these 12 were under 1 year of age, 9 males and 6 females.

None of the 15 in Hayley Green were very seriously ill and no organisms were cultured. Most of these cases could be put down to failure in feeding technique, and usually occurred in bottle fed infants where a poor standard of hygiene existed in the home. Fortunately none contracted the more serious type due to pathogenic coliform variants. Many more cases no doubt occurred at home that did not require hospitalisation, and in any case this is not a notifiable disease, so apart from those cases which I treated clinically, I could not state the extent of infection in this Borough.

I would only ask Mothers of infants to be very careful concerning the preparation of feeds and the cleanliness of bottles, teats etc. at all times, as certain types of this infection are serious.

If any Mothers have doubts about the correct procedure for sterilisation and milk feed preparation please see their Health Visitor at the nearest Child Welfare Clinic, or their own doctor. Digitized by the Internet Archive in 2018 with funding from Wellcome Library

https://archive.org/details/b30141527

# (d) <u>Tuberculosis</u>

The number of new cases of Pulmonary Tuberculosis notified in this Borough for 1963 was 11 as compared with 19 for 1962.

Although much has been done in the last decade to reduce the incidence of this disease, final eradication will prove extremely difficult, due to fresh importation into the Country, and to drug resistance of an estimated 1,800 cases in England and Wales, and finally to the failure of chronic domiciliary cases to maintain a Negative sputum by refusing to take their daily tablets of antituberculosis drugs.

The follow-up of contacts and the after-care of known cases continues to be the main concern of the special Health Workers associated with this disease under Section 28 of the National Health Service Act.

Tuberculosis still kills some 3,000 people a year and some 16,000 new cases of Respiratory Tuberculosis were notified in 1963 in England and Wales.

#### (e) Diphtheria and Poliomyelitis and Smallpox

I am happy to report that no case of these diseases occurred in this Borough in the year, I would however remind you that the danger of outbreaks of these diseases is not passed and the risk can only be diminished by co-operation of the community in continuing to maintain an effective level of resistance through immunisation. This is especially important with regard to Poliomyelitis and the simple procedure of taking oral polio vaccine drops by mouth. I ask that parents continue to see that their children are immunised and vaccinated without fail.

#### 2. Vital Statistics for 1963

The number of live births decreased from 787 in 1962 to 754 in 1963. The number of deaths increased from 484 in 1962 to 544 in 1963. The excess of births over deaths was 210 compared with 303 in 1962. The infant mortality rate continue to decrease over the last year and is now 14.6, with 11 deaths compared with 18 last year.

No maternal deaths occurred due to Pregnancy, Childbirth, or Abortion. Both Neo-natal and Ferinatal Mortality rates are down on last year.

As regards causes of death, Cancer of the Lung accounted for 20 deaths this year compared with 22 last year, and Coronary disease including Angina accounted for approximately the same figure this year as last, - 82 compared with 89. Bronchitis deaths in 1963 were 44 compared with 43 in 1962.

Fatal motor accidents in 1963 numbered 11 compared with 8 in 1962. All other fatal accidents of which the vast majority occur at home amounts to 11 in 1963 compared with 10 in 1962.

This ratio of fatal Home accidents to Road accidents is less than the national average, their being some 6,000 fatal road accidents compared with 8,000 accidents in the home in England and Wales per annum.

Even the same number, as occurred in this Borough signifies the fact that the Home can be a dangerous place. This is especially so with regard to the elderly, who are more likely to suffer from falls and burns, and every effort should be made to rid stairs, passages, doorways etc. of obstacles likely to cause a fall.

Corridors should be well lit and guards placed over fires. As regards young children the second commonest age group to suffer accidents in the home, burns are a frequent form of accident, and accidents caused by the consumption of medicines, and poisonous liquids in the toddler age group should be prevented by making sure that such things are kept well out of their reach.

and the product of the brief of a source of the bound of the extended of test has I address of shirth antanies allog Ions publish in endering ils retried with concrete the le l'regrange, Childhichh, de Alertian. Dob Mid-ertal and Parinetal Markality rates are down en itat.pear. It retries couses of farth, Growe of the Long scorouted for 10 dentita tale year converse with 21 last four, and Coronary Siessan  3.

# I would next like to draw your attention to some problems concerned with :-

## "High Density Accommodation"

This Borough is to provide high density accommodation in the form of multi-storey blocks of flats on the site of the old chain works near the centre of the town.

As much as the erection of this type of building may help meet the demand for Council accommodation it also creates certain problems which are common to all multi-storey dwellings.

The higher one lives the more concerned parents become over the safety of their children, and the more difficult it is for children to make use of playground facilities provided locally, their use being so important to the early training and education of young children.

Some may not take easily to this new type of living having come from older quieter housing estates. They may also feel a sense of loss of community life which the older neighbourhood held for them.

A garden can be a serious burden to some, others will find life in a flat will rob them of the pleasures of gardening.

The noise and bustle and lack of privacy more common to flat life may take some time to get used to, in fact some may never get used to it.

These and other facts call for a very careful selection of tenants for this type of accommodation, and it must be realised that adjustment to this type of living may take an appreciable time.

# The next problem to concern us is:-

# Residential Accommodation and Industrial Noise

The Planning Law at present is weak in that the General Use Class is a broad group comprising both quiet and naturally noisy industries, the **he** being no planning permission required in changing from one type of industry to another within this same General Use Class.

Where there exists an intimate mixture of houses and industry, this change of industry may result in the creation of noise of great inconvenience to residents, and any "Reasonable Steps" the factory may be requested to take to lessen the noise may not be sufficient to prevent annoyance. Cases have arisen in this Borough from this cause and until there is an appreciable change in the law there will remain this weakness in preventing industrial noise from causing annoyance to occupants of nearby houses.

Structural alterations within the factory may on occasions considerably reduce the noise intensity to tolerable levels.

This condition whereby houses and industry are closely situated arises in most cases from the days before planning was required, or even thought of, and as a result we now suffer from the past mistakes of others.

The separation of industrial areas well away from residential sites by parks, playing fields or other green belt areas is not easy to achieve when land availability is limited.

# "Safety of Milk"

I would now draw your attention to the question of "Safety of Milk". As a Food and Drugs Authority it is our duty to make regular examinations of milk.

Twice during the year in February and again in May we compelled a milk producer under the Milk and Dairies (General) Regulations, 1959 Reg. 20 to Pastourise the milk he supplied in cartons in a Vending Machine, because tests showed that the milk contained live Brucella organisms which could give rise to illness in man.

The milk sold in this machine is untreated i.e. Tuberculin Tested which only denotes that the cows from which it came are free from Tuberculosis, it does not mean it has been heat treated to render it free of harmful organisms which may arise from the cow, or milk handler. Milk which has been heat treated by Pasteurisation is rendered safe.

Although compulsory Pasteurisation is a good safety measure in these cases, there is a delay of quite a considerable time between the taking of a milk sample and the reporting of its bacterial safety, thus permitting the consumption of this milk by the Public between the taking of the sample and the passing of a Pasteurisation Order.

5.

4.

the contraction provided they by approved from prior of each line by the

This break is a mostle bigh density accountables in the fam of

is and as the reaction of this way of building may have not the terms for Council association it also creates retain reaction anish way county to all additionation fealigner.

The define man links the univ conserved private bourse duer the malety of terry children, and the zone difficult is is for obliding to pain way of ployreneed traditions provised herally, their was bained an input and to the really cretering of shared or a pain of sure collifient.

dere may and take seally to this new type of living having sond from alder guister braining estates. They may also faul a seame of loss of company life which the older anglivertood hald for them.

fine will reb thim of the phoneures of graduating. Whe motes and bushin and have of privacy note common to first life any take some tills to get used to, to fait and day never got used to it. These and other facts call for a very credial schering of tents of the this type of isomerzed. then, will it has be realised then allowing to

#### "tal an micones of caldery and adt

Standingertal Langerstation and Industrial Links

Directory viscontides within the factory any as occulate yousing the module the roles interesting to tolevals.

in and creas from the deel before the dealers planting are reculted, or over thought of, and an a result we have suffer from the mat at stars of winnin. The second of talks their the second well any from from the second stars.

i avaid now drow prove attachtor as the quarties of Thefaty of Miller As - Food and Dears anuments it is our doly to avia regular

Solve having the rever is Mirrorry and egrin in her an compation a still product their the billy of Deirors (Common) Heplehann, 1969 Heplehan, 20 to institute the slik he signized in contour is a Verling Machine, house there have to filment in out.

#### "Safety of Milk" (continued)

The tendency for more milk to be Pasteurised is to be greatly encouraged, and it is hoped that the Public will support this by insisting on milk which has been heat treated, but until eradication of infected herds is achieved through slaughter of infected animals and immunisation of cattle with vaccine this source of infection will continue to be with us, indeed all non-pedigree cattle can be sold on the open market without the buyer having any knowledge of infection in the cattle for sale, thus permitting it bespread to other previously uninfected herds.

We can now reflect with some pride that Bovine Tuberculosis is no longer a Fublic Health problem, remembering that it took nearly 50 years to achieve this, often against bitter opposition.

Can we afford to be complacent with regard to this less dangerous infection in milk by permitting its survival in cattle when other European countries have succeeded in almost total eradication.

Until a Pasteurisation Order can be made to apply to an Infected Herd for a very much longer period than at present the risk of contaminated milk remains, for present legislation permits the removal of such an Order after the reporting of only one clear sample, when many infected cows are known to excrete this organism intermittently for many months. Such is the weakness in our present law regarding measures designed to control this infection, and because untreated milk can be dangerous milk, frequent regular sampling is essential in order to protect the consumer.

It is to be noted that the Ministry intend to designate all "T.T." milk which carries this risk as "Untreated" in October, 1964 and it is to be hoped that the Public will respond by obtaining only heat treated milk i.e. Pasteurised or Sterilised.

# Immunisation of Children at Clinics in Stourbridge

Before August, 1963 the Medical Officer of Health carried out three special immunisation sessions per month on behalf of the County under Section 26 of the National Health Service Act.

In order to conform with the generally accepted practice of carrying out immunisation at Child Welfare Clinics, the County have stopped these special sessions per month and undertaken immunisation as part of the routine work at Child Welfare Clinics.

Comparing the number of immunisations carried out under the previous scheme, with those under the new arrangement covering a period of six months ending 31st December, 1963 i.e. with four months under the new scheme, the figures showed an increase of over 20% in numbers immunised. This is to be expected as the number of sessions available now has increased considerably.

It is interesting to note that during the first six months of this new arrangement the ratio of number of children seen by the Assistant County Medical Officer to the number of immunisations given vary according to the District.


Wollaston clinic works out at 4.0 children seen per immunisation

Vollescote	"	"	"	"	4.4	11	"		
Orchard Lane	a	"	u		5.8		a	а	
New Road	"		"	"	7.1		"		"

Many factors are involved in accounting for this variation in districts e.g. number of sessions per month; popularity of attendance at clinics; immunisation measures available through alternative means i.e. family doctor, effective liaison between families and Health Visitors etc.

Generally speaking I would say the new scheme is certainly an improvement on the old system and is to be welcomed.

6.



#### Food Handling and Personal Hygiene

7.

Due to the relative affluence of present day society and its willingness to seek time and labour saving devices, the Food Trade has been stimulated to produce ever greater varieties and quantities of pre-cooked ready to ent packaged foods to suit our taste.

The onus of ensuring a safe and wholesome product lies with the Food Trade, and as rare as the occurence must be when compared with the number of tinned and packaged foods consumed, the outbreaks of Typhoid at Harlow and Aberdeen due to infected food serve to remind us of the vital importance of maintaining the strictest hygienic precedutions in the preparation and handling of food, be it in a large canning factory, food store or our own kitchen.

If primary cases arise mainly as a result of consumption of an infected food, subsequent or secondary cases commonly arise as a result of a failure to maintain a satisfactory standard of personal hygiene, thus leading to the easy transmission of infection from one person to another through the handling of food. It is almost impossible to prevent infecting ones hands after using the toilet, and this has been proved by bacteriological tests. The advice "Wash your Hands" is not just a plea for aesthetic purposes but a vital necessity if transmission of these diseases by this route is to be prevented.

Because of the ease with which a contaminated slicing machine can infect a quantity of other food, all operators of such machines should ensure that these are cleaned frequently during the day.

This is especially important when dealing with assortments of cooked foods.

5,860 notified cases of Food Poisoning in England and Vales during 1963 should remind us to take every precaution.

The storage and cooking of food is important. Cooked food should be stored under refrigerated conditions as any contamination is unlikely to increase in amount and infect all the product at a reduced temperature. Proper cooking temperatures are equally important as most organisms are destroyed when food is cooked at proper heat for the correct time.

This is especially important when large rounds of beef are only adequately cooked on the outside, leaving the central portion almost unaffected by the oven temperature.

Stourbridge has been fortunate in that the numbers of notified cases of dysentery and food poisoning are small, but it is well recognised that notification of these and other intestinal disorders is only fractional. Because the risk of infection is increasing due to more frequent travel abroad, and to the altered eating habits of the community, and also because symptomless carriers of these diseases are relatively common, our standard of personal hygiene with regard to Food handling must remain high at all times wherever we work.

Food handlers should remember the consumer when preparing food in canteens, shops and restaurants, or in kitchens in their own homes, and realise that, "Their Health is in your Hands".

Before I conclude may I express the hope that the decision taken by this Council to Fluoridate its water supply be implemented soon, and that the various authorities concerned with the practical application of Fluoridation achieve this end without undue delay.


I now take this opportunity to express my gratitude to the Chairman of Fublic Health Committee Councillor Beasley and to all members of the Fublic Health Committee for their help and consideration, and to the Town Clerk, Mr. Drury, and his staff for their help and advice, and to all other Chief Officers and their staff.

I would like to take this opportunity of welcoming Dr. John Twomey who took up his appointment in August as Deputy Medical Officer of Health to this Borough.

Lastly I should like to thank the Chief Public Health Inspector, Mr. Kent, and his staff and Mr. Fosbrooke the Chief Clerk who joined us during the year and the clerical staff for their willing and ready co-operation at all times.

> I am, Mr. Mayor and Gentlemen, Your obedient servant, CLAYTON W.J. HINGSTON Medical Officer of Health.

- 7 -



# Statistics and Social Conditions

The town is partly residential and partly industrial, and the chief industries are galvanised hollow-ware and iron-founding, engineering, manufacture of forgings, spades and shovels, chains, fireclay and electrical products, wire goods, kitchen-ware, skin rugs and gloves, scholastic equipment.


The Area of the Borough is	. 4,214	Acres.
viz: Stourbridge	. 1,920	18
Lye and Wollescote	. 1,025	=
Pedmore	. 1,269	
Number of Inhabited houses 1963/4		
Rateable Value at 31st December, 1963		
Sum represented by a penny rate (revised es	timate) 1963/4 .06,700	

# Statistical Memorandum

Population, estimated mid-year	1963	44,860
Birth Rate per 1,000 estimated	resident population	16.8
Adjusted Birth Rate "	н и	15.9
Crude Death Rate per 1,000		12.1
Adjusted Death Rate per 1,000	n 11	13.5
Infantile Death Rate per 1,000	Live Births	14.6

# Vital Statistics Mothers and Infants


Live Births					754
Rate per 1,000 populati	.on			1.0	16.8
Illegitimate Live Births	(per cent of to	tal liv	re birt	hs)	5.0
Stillbirths		***			10.5
Rate per 1,000 total li	ve and still of	rens			762
Total live and still birt					11
Infant Deaths (deaths und	(er one year)				
Infant Mortality Rates Total infant deaths per	. 1 000 total li	to him	he		14.6
Legitimate infant deat	ha now 1 000 la	citinat	te liv	birth	
Illegitimate infant de	ins per 1,000 10	illarit	tinate	live h	
Illegitimate infant de	satis per 1,000	r four	voake	ner	
Neo-natal Mortality Ra	tte (deaths unde	ha)	WGGED	201	10.6
1,000	total live birt	ns)	- one :	rook no	
Early Neo-natal Mortal	Lity Rate (death	bal	r one i	acon to	10.6
1,000	total live birt	and d	aatha i	mder o	
Ferinatal Mortality Re	tte (stillbirths	and et	ill hi	ethe)	20.9
week combined per 1	,000 total live	and St.	LIL UL.		2017
Figures for England an	nd Wales:				21.1
	t Mortality		•		14.2
	tal Mortality				29.3
Ferina	atal Mortality		•	••	27.5
Deaths of	Infants under O	ne Yea	r of A	дe	
1763 0113 01	THEATON GIRGON O				
			M.	F.	Total
Legitimate			3	7	10
Illegitimate			1	-	_1
11108401000			4	7	11
			-		
Deaths of	Infants under 4	Weeks	of ag	<u>e</u>	
			м.	F.	Total
Legitimate			2	5	7
Illegitimate			1	-	1
TTRETOTIGOO			3	5	8
Deaths of	Infants under 1	Week	of Age	-	
			М.	F.	Total
Legitimate			2	5	7
Illegitimate			1	-	1
			3	5	8
				S 3 5 7 5 2	



# Causes of Deaths in Infants

Causes	<u>Under 1 year</u>	Under 4 weeks
<ol> <li>Myelomeningocele</li> <li>Asphyxia</li> <li>Gastro Enteritis</li> <li>Cerebral Trauma</li> <li>Prematurity</li> <li>Prematurity</li> <li>Pneumonia</li> <li>Blood Dyscrasia</li> <li>Abeflectasis</li> </ol>	1 1 1 - - -	- - 1 4 1 1
	3	8

		Males			Females	
	Total	Legit.	Illegit.	Total	Legit.	Illegit.
Live Births	368	34,8	20	386	368	18
Still Births	4	4	-	4	4	-
			+			
Deaths of Infants						
Under 1 year of age	4	3	1	7	7	-
Under 4 weeks of age	3	2	1	5	5	-
Under 1 week of age	3	2	1	5	5	-



DEATHS

Males ...

2533

Crude Death Rate per 1,000 estimated resident population ... 1[.1 Adjusted Death Rate " " " " " ... 13.5 Death Rate for England and Wales

undarx         th weeks         1 -         5 -         15 -         25 -         35 -         45 -         55 - $\gamma$ weeks         and $\gamma$ meeks $1  5  1  5  4  $ $$ -			E					AGE	IN YEARS	RS.				
Tuberculosis, RespiratoryM2 <th>OF</th> <th>Sex</th> <th>Total all ages</th> <th>under 4 weeks</th> <th>4 weeks and ynder</th> <th></th> <th></th> <th></th> <th></th> <th></th> <th></th> <th>- 55 -</th> <th>- 59</th> <th>75 and over</th>	OF	Sex	Total all ages	under 4 weeks	4 weeks and ynder							- 55 -	- 59	75 and over
Malignant Necplasm, StemachM10<	Tuberculosis,	MP	2		11						1.	77	- 1	
Malignant Necplasm, Lung, Brenchus $\mathbb{F}$ $\mathbb{E}$ $\mathbb$	Malignant Necplasm,	4 2	10		1	1						5	0	m
Malignant Nechlasm, Lung, BrenchusM15		84	3	•	•	•	,		1	1		+	+	+
Malignant NecplasmF5<	11. Malignant Neoplasm, Lung,	M	15	•	1	1	1	1	1	1	3	9	9	1
Mailgnant Necplasm, Breast $\mathbb{M}$ $\mathbb{Z}$ <th< td=""><td>Bren</td><td>P4</td><td>2</td><td>,</td><td>1</td><td>1</td><td>1</td><td>1</td><td>1</td><td>,</td><td>1</td><td>1</td><td></td><td>4</td></th<>	Bren	P4	2	,	1	1	1	1	1	,	1	1		4
Malignant Necplasm, UterusF5 <td>Malignant Neoplasm,</td> <td>W</td> <td></td> <td></td> <td>•</td> <td>1</td> <td>1</td> <td>1</td> <td>•</td> <td>1</td> <td></td> <td>•</td> <td></td> <td></td>	Malignant Neoplasm,	W			•	1	1	1	•	1		•		
Malignant Necplasm, UterusF52Cther Malignant and Lymphatic NeeplasmsM352222Leukaemia, AleukaemiaM721211Leukaemia, AleukaemiaP21211Leukaemia, AleukaemiaP211Vascular Lesicns of MgyrqugP1Vascular Lesicns of MgyrqugP1Vascular Lesicns of MgyrqugP1 <t< td=""><td></td><td>F4 1</td><td>9</td><td>1</td><td>1</td><td>1</td><td>1</td><td></td><td>1</td><td></td><td>et (</td><td></td><td>4.</td><td></td></t<>		F4 1	9	1	1	1	1		1		et (		4.	
Cther Malignant and Lymphatic NeeplasmsM $35$ F21 2122 2222 2222 2222 2222 2222 2222 	13. Malignant Neeplasm, Uterus	F4	5	1	1	•	1	1		1	2	-	-	-
Ivertified of the second of		M	35	1	•	2	•	1	1	1	2	4	17	10
LeukaemiaM		ρ4	21		•	1	1	1	1	-	+	4	6	9
Diabetes $\mathbb{P}$ $\mathbb{Z}$ $\mathbb$	15. Leukaemia, Aleukaemia	M	1	1	1	1	1	1	1	1	1	1		1
DiabetesM1111111Vascular Lesions of MarytusF $\frac{1}{2}$ 21111Vascular Lesions of MarytusF $\frac{1}{45}$ 11111Coronary Disease, AnginaF $\frac{1}{45}$ 11111Hypertension with Heart DiseaseF $\frac{1}{6}$ 11111Hypertension with Heart DiseaseF $\frac{1}{6}$ 11111Other Heart DiseaseF $\frac{1}{6}$ 111111Other Heart DiseaseF $\frac{1}{6}$ 1111111Other Heart DiseaseF $\frac{1}{6}$ 11111111Other Circulatory DiseaseF $\frac{1}{6}$ 11111111InfluenzaF11111111111F1111111111111InfluenzaF11111111111F1111111111111InfluenzaF11111111111F		P4	5	1	1	1	1	1	1	1	1	+	-	1
Vascular Lesions of Mervius SystemF2<		W	-	1	1	1	1	1	1	1	1	1	1	1
Vascular Lesions of Maryaus SystemM $4.9$ F $1.6$ L $1.6$ T $1.6$ T<		F4	0	1	1	1	1	1	,	1	1	1	1	2
Coronary Disease, Angina $F$ $42$ $  -$	Vascular	-	64	1	•	1	1		-	1 .		10	16	20
Coronary Disease, Angina       M       50       -<		-	5	1		1	1	1	1	-		0 .	11	54
Hypertension with Heart Disease $F$ $32$ $   -$ <td>Coronary Disease,</td> <td>*</td> <td>20</td> <td></td> <td>•</td> <td></td> <td>1</td> <td>1</td> <td>1</td> <td>,</td> <td>~ ·</td> <td>0</td> <td>50</td> <td>11</td>	Coronary Disease,	*	20		•		1	1	1	,	~ ·	0	50	11
Hypertensity with Heart Disease       F       6       -       1       1       -       -       1       1       -       -       1       1       1       -       -       1		4 2	25	,		1	1	1			-		0 +	10
Other Heart Disease       F       L2       L2 <thl2< th="">       L2       L2       <thl2< th=""></thl2<></thl2<>	1%. hypertension with heart Disease	a s	~~				1		-	1			0-	+ c
Other Circulatory Disease $m$ $\frac{22}{12}$ $\frac{1}{12}$ $\frac{1}{$		4 2	0 000								10	1 +	the	10
Other Circulatory Disease       F       4.6       -       1		e p	22			-				- 1	10		, r	24
Influenza     F     12     -		4 2	44									- 07	-02	
		R	12	•	•	1	ı	1		,	•	•	3	6
1	22. Influenza	W	+	1			,	1	,	,	,	+	1	
		84	1	•	•	1	1	1	1	1	1	1	1	1

CAUSES OF DEATH (con	(continued	(											
							AGE	E IN	YEARS				
CAUSE OF DEATH	Sex	Total all ages	Under 4 w 4 weeks and y	4 weeks and under ? Year	1	- 2	- 15 -	25 -	35 -	45 -	55 -	- 59	75 and over
23. Pheumonia	W	15	1	1	1	1	1	1	+	2	-	9	5
	F4	15	+	1	,	1	1		1	-	1	9	1
24. Bronchitis	M	38	•		1	1	1	,	•	3	8	15	12
	F4	9		1		•	1	1	1	,	1	+	5
25. Other Diseases of Respiratory	a se			1	1	1	1	1	1	1	,	1	
26. Ulcer of Stomach and Duodenum	4 2	- M									1 -	10	+
	p.	1 =	1	1	1						-	2	
27. Gastritis, Enteritis and	W	.0	1	1	1								- +-
Diarrhoea	54	+	1	1	1	1	1	1	1	1	,	,	
28. Nephritis and Nephrosis	W	2	•	1	1	•	1		1	,	2	•	. 1
	F4	1	1	1	1	1		,	,	1	1	1	
29. Hyperplasia of Prostate	W	5	1	1	1	1	1	1	1		+	2	2
31. Congenital Malformations	29	4-4		14								"	11
32. Other Defined and Ill-Defined	2	18	1 10	- 1	-				2	+	2	2	6
Diseases	F4	24	4	1	,		1	2		2	110	1.0	7
33. Motor Vehicle Accidents	M	6	1	1	1	1	3	1	2	1		5	
-	8	2		•	1	1	1	1	1	1	1	2	1
34. All Other Accidents	×	5	1	1		1	,	2	+	1	1	-	+
	14	9	1	-	1	1	1	1	1	**	1	*-	3
35. Suicide	×	5	1	1	,		1	1		2	+	1	1
	F4	2	•	1	1	1	1		1	1	2	1	1
and a second	:						•						
TOTAL ALL CAUSES		303	5	- 0	4 1		m 1	9 6	00 (1	21 12	58 27	105	94 124
	_		_									-	

- 11 -

#### SECTION B

#### GENERAL PROVISION OF HEALTH SERVICES FOR THE AREA

## Public Health Officers

Farticulars of the Public Health Officers, together with information as to their qualifications, are set out on page 2.

# Laboratory Facilities

Examination of clinical material (sputum, swabs &c.) is carried out by the Public Health Laboratory Service, Royal Infirmary, Worcester. This applies also to consumer samples of milk, water and ice-cream. Producer samples of milk and water are examined bacteriologically by the County Laboratory, Worcester, in addition to all chemical samples of food, drugs and water.

# Clinics and Treatment Centres

There are six Infant Welfare Centres in the Borough as follows:-40, New Road, Stourbridge; St. Michael's Church Hall, Westwood Avenue, Norton; Assembly Rooms, Meriden Avenue, Wollaston; Parish Rooms, Hagley Road, Pedmore; Community Centre, Wassell Road, Wollescote; and Orchard Lane, Lye.

# SANITARY CIRCUMSTANCES OF THE AREA Water Supplies

The water supply to the Stourbridge area is controlled by the North West Worcestershire Water Board by an Order which came into being on the 1st October, 1962, under the North West Worcestershire Water Board's Order, 1962, No. 1561. The Board is composed of 14 members nominated by the Boroughs of Bewdley, Kidderminster and Stourbridge, Urban Districts of Amblecote, Brierley Hill and Stourport and the Rural Districts of Kidderminster, Droitwich, Martley and Tenbury.

It may be of interest to note that the supply arrangements in the Borough of Stourbridge were first provided by the Stourbridge Water Works Company which functioned from 1857 to 1909. The functions of the Company were taken over by Act of Parliament in 1909 by the Stourbridge and District Water Board which continued to operate from that date until its dissolution in 1962.

There are three Fumping Stations serving the Stourbridge area, two of which are situated in the Urban District of Amblecote, and the third in Brierley Hill. At each of the Pumping Stations there are two boreholes and these are tubeprotected for part of their full depth. and generally penetrate into the upper Bunter Sandstone. The supply from these Pumping Stations is pumped into the two well defined areas of supply, the high level and the low level. The high level area which includes the recent housing developments in the Pedmore and Wollescote Districts of the Borough, has a consumption of about .6 million gallons per day, and the supply to the area is derived normally from the Coalbournbrook Pumping Station. There is standby plant available at the Mill Meadow Station. Both of these Stations are situated in Amblecote and pump water to a balancing tank covering the area and sited at Wychbury Hill in the Rural District of Bromsgrove.

It is in the low level area of supply that the major part of the Borough of Stourbridge is situated, and the consumption of this area is more than two million gallons per day. The major part of this supply is provided from the Tack Lane Pumping Station and augmentation is obtained from the Coalbournbrook Station with appropriate duplicate standby plants available at all the three Stations operated by the Board for this part of their limits of supply.

The Boards area of supply is over more than 230 square miles and serves a population of about 160,000.

#### Drainage and Sewerage

The main sewers in the Stourbridge area are under the control of Stourbridge Main Drainage Board. The sowers in Lye and Wollescote area are under the control of the Upper Stour Valley Main Sewerage Board.

The sewage is conveyed to the Whittington sewage farms belonging to these Boards and is treated on the Broad Irrigation principle.


#### SECTION D

Housing work is referred to in the Report of the Public Health Inspector.

#### SECTION E

Inspection and Supervision of Food

Details of the inspections carried out during the year will be found in the Fublic Health Inspector's Report.



STOURBRIDGE INFECTIOUS DISEASE AND INFANT MORTALITY FIGURES 1953 - 1963

	Diseases	1963	1962	1961	1960	1959	1958	1957	1956	1955	1954	1953
	Scarlet Fever	21	20	4,8	33	78	57	37	32	22	54	104
	Whooping Cough	8	4	3	7+0	33	24	130	96	85	132	72
	Policmyelitis (Paralytic) New Cases	1	1	-	1	ı	<del>7-</del>	1	-	۴	2	٢
	Measles	864	9	988	N	659	110	778	16	94.44	4	964
	Meningococcal	ı	1	ı	1	٢	ı	4	2	4	1	1
	Diphtheria	1	1	1	1	I	1	1	ı	1	1	1
	Dysentery	6	411-	1	6	17	30	3	37	17	29	9
13	Food Poisoning	4	0	5	18	1	9	4	4	12	9	+
	Typhoid	1	1	1	1	1	1	1	1	1	1	1
	Paratyphoid	1	1	1	1	1	ı	1	I	1	ı	+
	Tuberculosis (Respiratory)	t. t	19	14	24	21	18	11	23	29	25	25
	Infant Mortality Rate	14.6	22.8	16.2	22.4	39.0	12.2	14.8	31.5	25.1	23.7	22.8
	Neesstal Mortality Rate	10.6	12.7	10.8	22.4	29.2						
	Perinatal	20.9	26.2	26.4	146.5	44.5						

- 13 -

YEAR, 1963 THE FOR TUBERCULOSIS) THAN (OTHER INFECTIOUS DISEASE OF CORRECTED' NOTIFICATIONS

	DEATHS	1	1	1	1	1	1	30	1	1	30
Cases Admitted	Cases admitted to Hospital		1	1	ı		1	2	4	1	3
Total No.	of Cases	6	1	۴	864	1	7	8	21	3	913
	65 and upwards	1	1	1	1	1	1	4	1	1	-
	45-64	I	1	1	1	1	1	5	1	1	5
	35-44	I	1	4	1	,	1	-	1	1	5
	25-34	1	1	1	2	1	5	1	1	1	4
	15-24	1	ĩ	1	5	1	5	1	2	1	12
	10-14	1	I	1	9	I	1	1	3	1	6
AGES	5 - 9	+	I	1	4-29	1	I	ı	14	+	4445
A	3 - 4	4	I	1	195	1	I	•	-	1	200
	1 - 2	3	I	1	205	1	i	0	٢	N	211
	Under 1 year	-	1	1	22	1	1	-	1	1	24
	DISEASE	Dysentery	Erysipelas	Food Poisoning	Measles	Ophthalmia Neonatorum	Puerperal. Pyrexia	Pheumenia	Scarlet Fever	Whooping Cough	TOTALS

The Pneumonia deaths refer to all cases of Pneumonia, including these not notifiable. All the Hospital cases were admitted to Hayley Green Isolation Hospital, Halesowen. NOTE:

- 14 -



# TUBERCULOSIS

# New Cases and Mortality during 1963

				New Cases				Deaths			
Age Periods			Respiratory		Non- Respiratory		Respiratory		Non- Respiratory		
			М.	F.	М.	F.	М.	F.	M.	F.	
0			-	-	-	-	-	-	-	-	
1			-	-	-	-	-	-	-	-	
5			-	-	-	-	-	-	-	-	
10			-	-	-	-	-	-	-	-	
15	,		-	1	-	-	-	-	-	-	
20			2	-	-	1	-	-	-	-	
25			-	-	-	-	-	-	-	-	
35			2	3	-	-		-	-	-	
45			1	-	-	-	-	-	-	-	
55			1	1	-	-	1	-	-	-	
65 and	upwards		-	-	-	-	1	-	-	-	
	TO	FALS	6	5	1 -	1	2	-	-	-	

# Summary of Cases of Tuberculosis on the

Register at the end of 1963

	Respiratory		Non-Respiratory	
	Males	Females	Males	Females
No. of cases on Register, 1st January, 1963 No. of cases notified for the first	126	85	8	10
time during the year under the Regulations	6	5	-	1
No. of cases first heard of otherwise than by primary notification No. of cases removed from Register in a previous Quarter which have	2	1	-	-
been restored to Register during the Quarter	2	-	-	-
TOTALS	136	91	8	11
No. of cases removed from Register during the year	47	29	1	4
No. of cases remaining on Register at the end of the year	89	62	7	7

						• "II	
christeri bi							

#### Summary of Canes of Eugereellonia on the

Logistar at the and of 1903

## ANNUAL REPORT

# of the

# CHIEF FUBLIC HEALTH INSPECTOR

for

1963

To The Mayor, Aldermen and Councillors of the Borough of Stourbridge.

Mr. Mayor and Gentlemen,

I have pleasure in presenting the report on the work carried out by the Public Health Department for the year ended 31st December, 1963.

The main details are in tabular form but I would like to draw attention to some matters of particular interest.

In July the Offices, Shops and Railway Premises Act, 1963 was put on the Statute Book, which makes provision for the safety, health and welfare of people employed in these premises. It comes into force on 1st August, 1964, after which date a complete survey of all premises under the Act will have to be made.

On the 1st October, The Neat Inspection Regulations, 1963 came into operation. The Regulations were very far reaching and set new standards of Meat Inspection throughout the Country.

Milk (Special Designation) Regulations, 1963, Liquid Egg (Pasteurisation) Regulations, 1963 and Bread and Flour Regulations, 1963 were put on the Statute Book, and come into force during 1964.

Mr. R.L. Noons, an additional Pupil Public Health Inspector, commenced his duties with the Department on July 29th.

Mr. Powell, Chief Clerk, retired at the end of March after 22 years service with the Council, I had worked with him since 1945 and would like to express my thanks and appreciation to him for his willingness and co-operation at all times.


I am grateful to the Chairman and Members of the Public Health Committee for their active interest and support, and to Mr. A.F. Drury for his helpful guidance. I also wish to express my appreciation of the conscientious service rendered by the Departmental Staff and to other Council Officers for their co-operation throughout the year.

I am,

Mr. Mayor and Gentlemen, Your Obedient Servant,

A.E.K. KENT

Chief Public Health Inspector.



# COMPLAINTS

# 514 complaints were received during the year.

# PUBLIC HEALTH DESPECTION OF THE AREA


The following data is given in accordance with Article 25(20) of the Fublic Health Officers' Regulations, 1959:-

Inspection of houses unde Re-inspection " "	"	н н	::	168 404
Inspection under Housing	Regulatio	ns		207
Re-inspection "	"			184
Houses let-in-lodgings (v	visits and	revisits)		14
Dairies				18
Drainage				247
Drainage - re-inspections				176
Bakahouses				4
Food Preparation Premises				52
Factories				42
Factories (Clean Air Act)	(visits	and re-visit:	3)	173
Inspections Clean Air Act				133
Licensed Premises and Clu				19
Mortuary				12
Miscellanaous				202
Meat Inspection:				
Cattle			2	,002
Cattle	::	.:	2	
Cattle Pigs		 	·· 2 ·· 5 ··11	,269
Cattle		::	5	,269
Cattle Pigs Sheep	  	  	5 11	,269 ,687 4
Cattle Figs Sheep Public Conveniences Fetroleum	··· ·· ··	  	•• 5 ••11 ••	,269
Cattle Figs Sheep Public Conveniences Fetroleum Piggeries	··· ·· ·· ··	   	5 11 	,269 ,687 4 36
Cattle Figs Sheep Public Conveniences Petroleum Piggeries Rats and Mice	··· ··· ··· ···	   	5 11  	,269 ,687 4 36 13 189
Cattle Figs Sheep Public Conveniences Petroleum Piggeries Rats and Mice Refuse Tips	··· ··· ··· ···	··· ··· ··· ···	5 11  	,269 ,687 4 36 13
Cattle Figs Sheep Public Conveniences Petroleum Piggeries Rats and Mice Refuse Tips Shops Act, 1950	··· ··· ··· ··· ···		5 11  	,269 ,687 4 36 13 189 35 2
Cattle Figs Sheep Public Conveniences Petroleum Piggeries Rats and Mice Refuse Tips Shops Act, 1950 Shops re unfit food	· · · · · · · · · · · · · · · · ·		5 11   	269 ,687 4 36 13 189 35 2 23
Cattle Pigs Sheep Public Conveniences Petroleum Piggeries Rats and Mice Refuse Tips Shops Act, 1950 Shops re un21t food Scrap Metal Dealers	· · · · · · · · · · · · · · · · · · · ·		5 11   	,269 ,687 4 36 13 189 35 2
Cattle Figs Sheep Public Conveniences Petroleum Piggeries Rats and Mice Refuse Tips Shops Act, 1950 Shops re unfit food Scrap Metal Dealers Tents, Vans and Sheds	        		5 11    	269 ,687 ,4 36 13 189 35 2 23 3
Cattle Figs Sheep Public Conveniences Petroleum Piggeries Rats and Mice Refuse Tips Shops Act, 1950 Shops re unfit food Scrap Metal Dealers Tents, Vans and Sheds Tuberculosis After-Care C		· · · · · · · · · · · · · · · · · · ·	·· 5 ··11 ·· ·· ··	,269 ,687 ,4 ,36 ,13 ,189 ,35 ,2 ,23 ,3 ,21
Cattle Figs Sheep Public Conveniences Fetroleum Piggeries Rats and Mice Refuse Tips Shops Act, 1950 Shops re unfit food Scrap Metal Dealers Tents, Vans and Sheds Tuberculosis After-Care O Vermin Infestation (exclu	ding Rats	· · · · · · · · · · · · · · · · · · ·	·· 5 ··11 ·· ·· ·· ··	,269 ,687 4 36 13 189 35 2 3 21 6 37
Cattle Figs Sheep Public Conveniences Petroleum Piggeries Rats and Mice Refuse Tips Shops Act, 1950 Shops re unfit food Scrap Metal Dealers Tents, Vans and Sheds Tuberculosis After-Care C	ding Rats	· · · · · · · · · · · · · · · · · · ·	·· 5 ··11 ·· ·· ·· ··	,269 ,637 ,4 36 13 189 35 2 23 3 21 6

# PRELIMINARY NOTICES

A total of 98 Preliminary Intimation Notices were served during the year affecting 127 promises. These, in general, took the form of letters giving particulars of defects and suggestions as to repairs etc. necessary to remedy the defects.

	No. of Notices	No. of Houses or Premises affected
General defects of houses	2474	49
Defective water closets	15	24
Defective drainage & obstruction	20	29
Factories Act - sanitary accommodat	ion	
& ventilation contraventions	2	2
Food Hygiene Regs. contraventions	3	3
Undemolished houses	4	5
Miscellaneous	8	13
Clean Air Act - contraventions	2	2
Totals	98	127



# STATUTORY NOTICES, 1963

The following Statutory Notices were served during the year -

Public Health Act, 1936		No. of Notices	No. of Premise Affected
Abatement of Nuisances (S.93) Drainage (S.39)		18 6	1 <u>3</u> 6
Defective Water Closets (S.45) Paving (S.56)		3	2
Housing Act, 1957			
Notices to Appear before Council			
(S.16 & 18)		26	51
		43	31
Closing Orders (S.17 & 18)		6	4
Requisition for Information(S.170)		14	37
Notices to Quit (S.22)		1	1
Deman of Parties (0 150)		1	1
IIndontaliana (C. 16)	••	1	1
Housing Act, 1961			
Overcrowding - Multiple Occupation	(S.19)	) 5	3
Rent Act, 1957			
Notice to Remedy Defects		1	1
Food and Drugs Act, 1955			
Prohibiting Sale of Milk (Milk Regulations)		1	1
Clean Air Act, 1956			
Notice requiring occupier to furni: information (S.8)	sh	8	8
RENT ACT, 1957			
The following particulars are given ration of the Rent Act, 1957:-	ven fo	or the year	relating to the

# Part 1 - Applications for Certificates of Disrepair

(1)	No. of applications for certificates 1	
(1) (2) (3)	No. of decisions not to issue certificates NIL No. of decisions to issue certificates	
121		
	<ul> <li>(a) in respect of some but not in all defects 1</li> <li>(b) in respect of all defects NIL</li> </ul>	
(4)	No. of undertakings given by landlord under	
	paragraph 5 of First Schedule 2	
(5)	No. of undertakings refused by Local Authority under prov	riso
	to paragraph 5 of the First Schedule NIL	
(6)	No. of Certificates issued NIL	
	Part 11 - Applications for Cancellation of Certificates	
(7)	Applications by landlords to Local Authority for	
,	cancellation of certificates NIL	
(8)	Objections by tenants to cancellation of	
• •	certificates NIL	
(9)	Decisions by Local Authority to cancel in spite	
	of tenants' objection NIL	

1961., TAA MILINGIA

(er.s) aid wast algident - pullerscrawd

Tell and Amer

The Los to Labor Suracta

Film ho all 5 guild the se

Alena Ale Ant, 1946

select at relation publication so liss

TRACE, TOA STREET

The following matchights are given for the more sularing to the

strended to be the day the day in the strend of the second

as realized the militarian rais and the last a start

 (2) Annitantiana in institution's to Lorent Authority for connellation of constitutions of contribution in to constitution of contributions in toola distantion of an institution of constitution of of formation constitution of forest Authority in the

### Housing Act - Improvement Grant

Applications for Improvement Grants were received as follows:-

	No. of Applications	No. Approved
Standard Grants	27	24
Discretionary Grants	49	37

# DEMOLITION OPDERS

Thirty-one Demolition Orders were made during the year in respect of the following houses:-

> Nos. 12A, 14, 16, 18, 20, 22, 24, King Street, Wollaston, Stourbridge.
> Nos. 182, 183, 184, High Street, Lye, Stourbridge.
> No. 12, Lion Street, Stourbridge.
> Nos. 20, 21, 22, 23, Firmstone Street, Wollaston, Stourbridge.
> No. 8, Connops Lane, Lye, Stourbridge.
> No. 234, Stourbridge Road, Lye, Stourbridge.
> Nos. 1, 2, 3, 4, 5, Union Street, Stourbridge.
> Nos. 44, 46, 48, King Street, Wollaston, Stourbridge.
> Nos. 24, 26, 28, 30, 32, 34, Norton Road, Stourbridge.

### CLOSING ORDERS

Under the provisions of the Housing Act, Closing Orders were made on the following properties:-

No. 8, Enville Street, Stourbridge.

No. 1, Hall Street, Oldswinford, Stourbridge.

No. 214, High Street, Lye, Stourbridge.

No. 14, Rufford Street, Lye, Stourbridge.

#### CLEARANCE AREAS

During the year one Clearance Area was declared in respect of the following properties:-

Dwelling houses Nos. 169, 171, 173, 175, 177, 179, 181, 183/5, 187, 189, 191, 201, Stourbridge Road, Stambermill, Stourbridge.

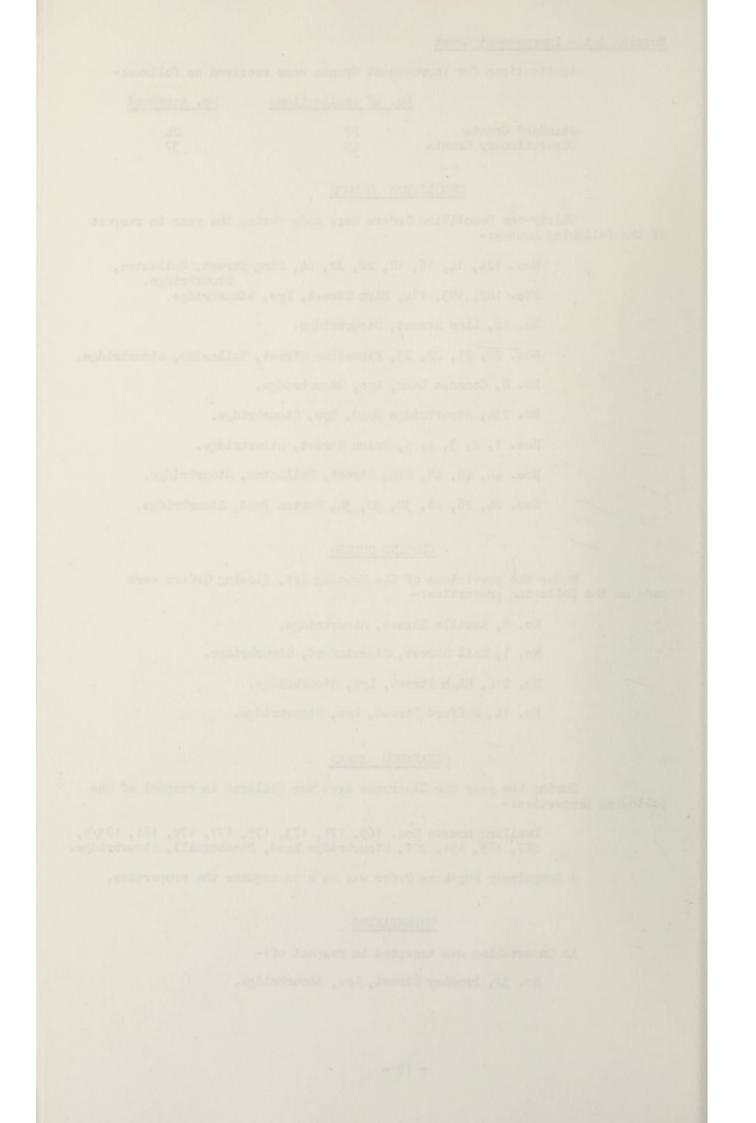
A Compulsory Furchase Order was made to acquire the properties.

#### UNDERTAKING

An Undertaking was accepted in respect of :-

No. 32, Bromley Street, Lye, Stourbridge.

- 19 -



#### BACTERIOLOGICAL EXAMINATION

as follows: -

153 samples were submitted for bacteriological examination

			Satisfactory	Unsatisfactory
Cream sponge			10	2
Milk			107	1
Sweetoned whipped	cream		-	1
Pasteurised cream			2	-
Ice cream			22	-
Iced lollipop			1	-
Cream (fresh)			2	-
Flavoured milk dr:	ink		2	-
Chocolate ice			1	-
Whipped orean			1	_
Letton cheese			1	-
			14.9	L
The unsatisfacto	ory res	ults	were as follows:	- 100

- Cream Sandwich This sample which was brought in by a householder, had been out and out of deep freeze for 48 hours. The surface colony count at 37°:- 3,300,000 org./g Coliform present in 0.01 g. (Faecal coli present in 0.1g.). Organisms of salmonella or dysentery groups NOT FOUND. (Further sample from Producer proved to satisfactory.
- 2. Cream Sandwich Surface Colony Count 3,360,000 per ml. Faecal type ABSENT.
- 3. Sweetened Whipped Cream Methylene blue decolourised in 1/2 hour.
- 4. <u>Milk A sample of T.T. milk (untreated sold in January) from a vending</u> machine in cartons was found to contain live Brucella organisms (the causative agent of Undulant Fever in man). The producer from outside the Borough was immediately served with a notice under the provisions of Section 20 of the Milk and Dairies (General) Regulations, 1959 to cease selling raw milk in the Borough.

In April the Staffordshire County Council and the Medical Officer of Health for the District in which the Farm is situated reported negative samples and in consequence the Frohibition Notice was removed. In May both ourselves and the Staffordshire County Council again found the presence of live Brucella organisms in samples taken at the Farm and from the vending machine. Immediately Prohibition Notices were again served ordering that the milk be Pasteurised but in the meantime remembering the six weeks lapse between the taking of a sample and the result, who can tell what untold harm may have been done particularly when the public have been led to believe that T.T. milk is the best value and the safest when in fact it is not.

It is obviously necessary in spite of the outcry which will arise from the few "anti treatment" people that either all milk should be heat treated or all milking covs should be suitably vaccinated and the disease eradicated as has happened in the case of Tuberculosis.

#### MARADALIN TUTULA CARDINA

anterpolares lost alchestad for hospital and and and

-18051197 MB

and the set of the set

and the set of the set

Annual for the second below found 32,200,000 per pl. Standa 5374

rest of the second s

Alle deserved to the second of the second of the onlock when the second se

FOOD AND DRUGS ACT, 1955 494 samples were taken during the year, of these 39 were found to be adulterated, below standard or otherwise not complying with prescribed requirements.

and a station, out of a staticity of the	Satis	factory	Unsat:	isfactory
	Formal	Informal	Formal	Informal
Artificial "veeteners	-	1	-	-
Aspirin Tablets	-	3	-	-
Beef Curry (canned)	-	1	-	-
Beef with gravy(canned)	-	1	-	1
Beef burgers frozen	-	1	-	-
Beverage mix Biscuits	-	8	-	-
Butter	-	21	_	-
Braised Kidney in gravy(canned)	-	1	-	_
Cake and Fudding Mixture	-	1	-	-
Casserole Steak with gravy (canned)	) -	1	-	1
Casserole Steak	-	1	-	-
Cheese	-	1	-	-
Cheese Spread	-	4	-	-
Chicken in Chicken jelly(canned) Chicken Pie frozen	-	2	-	2
Chocolate Confectionery	-	10	-	3
Chicken Fritters	-	1	_	1
Chili-con-carne(canned)	-	1	-	_
Coffee Extract dried	-	3	-	-
Coffee and Chicory essence	-	2	-	-
Coffee Ground	-	1	-	-
Corned Beef (canned)	-	3	-	-
Cornish Pasties	-	3	-	-
Cough Pastilles	-	1	-	-
Cough Preparations	-	3	-	-
Cough Mixture	-	4	-	-
Condiment	-	1	-	-
Curried Chicken with Rice(canned) Custard Powder	-	1	-	-
Cream Sterilised	-	5	-	-
Cream Double	-	2	_	-
Dessert Mixture	_	2	_	_
Dessert Preparation	-	1	-	-
Diet Foods	-	2	-	-
Dripping	-	1	-	-
Egg and Bacon Pie(canned)	-	1	-	-
Faggots	-	2	-	-
Fish Cakes	-	3		-
Fish Paste	-	4	-	-
Fish Sticks	-	1	-	-
Fish(canned) Flavourings	-	43	-	-
Flour Confectionery	_	12	-	-
Flour Self-raising	-	5	-	-
Flour Flain	-	2	-	-
Flour Wholemeal	-	1		-
Fruit (canned)	-	5	-	-
Fruit Juice	-	2	-	-
Fruit Pie	-	3	-	-
Ham(canned)	-	1	-	-
Hamburgers frozen	-	1	-	_
Honey	-	4	-	
Hot Pot (canned) Horse Raddish sauce	-	1	-	-
Ice Cream	-	3	-	-
Ice Cream mix	-	1	-	-
Ice Lolly syrup	-	1	-	-
Ice Lolly mix	-	1	-	-
Ice pops	-	1	-	-
Iced Lolly	-	1	-	-
Irish Stew (canned)	-	1	-	-
Jam	-	6	-	-



# FOOD AND DRUGS ACT, 1955 (Continued)

	Satisfactory	Unsati	sfactory
	Formal Informal	Formal	Informal
Lard	- 1	-	
Luncheon Sausages	- 1	-	-
Luncheon Meat(canned)	- 2	-	2
Luncheon Meat Loaf (canned)	- 1	-	1
Margarine	- 4	-	
Marźipan	- 3	-	-
Mayonnaise	- 1	-	-
Malt Vinegar	- 2	-	-
Meat Faste	- 5	-	1
Meat Fie	- 1	-	-
Meat Pie with Vegetables(frozen)	- 1	-	-
Meat with Vegetables(canned)	- 2	-	2
Meat Loaf (canned)	- 1	-	-
Minced Beef Loaf canned)	- 1	-	1
Milk	- 93	-	1
Milk Condensed full cream sweeten		-	-
Milk Fudding (canned) Milk Bread	- 3	-	-
	- 2	-	-
Milk Evaporated full cream			
unsweetened Milk Substitute dried	- 1	-	-
		-	-
Mixed Grill in Rich Gravy(canned) Olive Oil	, =	-	1
	-	-	-
Ox Tongue (canned) Fanet Tablets		-	-
Paxadine		-	-
Pork Pie		_	_
	- 2	-	-
Fork Burgers (frozen)	- 2	-	1
Pork (canned) Pork Luncheon Meat	- 2	-	-
Forato Crisps	- 2	-	-
Preserves	- 4		
Ready Meal Mix	- 4		
Roast Beef with Gravy (canned)		10.2	_
Sauce	- 2	_	_
Sausages Pork	- 63	-	16
Sausage Rolls	- 2	-	_
Soft Drinks	- 17	-	-
Sausages (canned)	- 1	-	-
Sausages Beef	- 1	-	-
Savouries	- 1	-	-
Shandy (canned)	- 1	-	-
Soup (canned)	- 2	-	-
Soup (dried)	- 2	-	-
Steak and Kidney Pie	- 3	-	-
Steak and Kidney Pudding (canned)	) - 1	-	-
Stewed Steak with gravy (canned)	- 3	-	2
Steak Burgers (frozen)	- 1	-	1
Steakettes (frozen)	- 1	-	-
Steak and Kidney pie (frozen)	- 1	-	-
Stomach Preparation	- 3	-	-
Sugar Confectionery	- 10	-	-
Sugar	- 1	-	-
Spices	- 2	-	-
Tablets Laxative	- 1	-	-
Tablets Tonic	- 1	-	-
Tablets Vitamin	- 1	-	-
Table Jelly	- 2	-	-
Tea	- 1	-	-
Tomato Puree	/* 1	-	-
Turkey Pie (frozen)	- 2	-	1
Vegetables (canned)	- 4	-	
Vegetables (frozen)	- 3	-	-
Vegetables (dried)	- 2	-	-
Vegetables with meat (canned)	- 5	-	-
Vitamin Preparations			
	422		



# FOOD AND DRUGS ACT, 1955

List of samples regarded as adulterated, below standard or otherwise not complying with prescribed requirements:-

And and a second s	her Formal or Informal	Nature of Adulteration or Irregularity	Observations
Pork Sausages	Informal	Low meat content 61 per cent.	Letter to Manufacturers.
Pork Sausages	Informal	Low meat content 60 per cent.	Letter to Manufacturers.
Pork Sausages	Informal	Low meat content 60 per cent.	Letter to Manufacturers.
Fork Sausages	Informal	Low meat content 62 per cent.	Letter to Manufacturers.
Pork Sausages	Informal	Low meat content 61 per cent.	Letter to Manufacturers.
Pork Sausages	Informal	Low meat content 60 per cent.	Letter to Manufacturers.
Pork Sausages	Informal	Low meat content 59 per cent.	Letter to Manufacturers.
Fork Sausages	Informal	Low meat content 64 per cent.	Letter to Manufacturers.
Mixed grill in rich gravy	Informal	Low meat content of 63 per cent.	Letter to Manufacturers.
Chicken Fritters	Informal	Low meat content of 25 per cent against a recommended standard of 35. Article would be more accurately	Letter to Manufacturers. Agreed to raise chicken content to 35%.
Luncheon Meat Loaf	Informal	described as a rissole. Low meat content of 49 per	Product of Australia.
Fork Luncheon Meat	Informal	Low meat content of 73 per	No action. Only 75 deficient.
Milk (Channel Island)	Informal	cent. 5.0 per cent deficient in fat.	No action. Follow-up sample to be taken.
Stewed Steak with gravy	Informal	Low meat content of 71 per cent.	Only slight deficiency. No action.
Chicken Pie (frozen)	Informal	Low meat content of 17.3 per cent.	Letter to Manufacturers.
Turkey Pie (frozen)	Informal	Low meat content of 18 per cent.	Pollowed up by Informal sample which was genuine. No action.
Steakburgers (frozen)	Informal	Low meat content of 74 per cent.	No action. Slight deficiency.
Forkburgers (frozen)	Informal	Low meat content of 65 per cent.	Letter to Manufacturers.
Chocolate Confectionary (Skimmed Milk Block)		Incorrectly labelled in that "Hydrongenated Palm Kernel Oil" was listed in the ingredients as "H.P.K.O."	Letter to Manufacturers.
Ment Paste	Informal	Low meat content of 48 per cent.	Letter to Manufacturers. Follow-up samples to be taken.
Luncheon Meat (canned)	Informal	Low meat content of 74 per cent.	Foreign Produce. No action.
Luncheon Meat (canned)	Informal	Low meat content of 73 per cent.	Foreign Produce. No action.
Beef with gravy (canned)	Informal	Low meat content of 69 per cent.	Foreign Produce. No action.
		- 23 -	

#### WOOD JOIN EDINE CIDE COOK

list of any destruction of the children and, bollow standard as addressed

Preset in Predmon.

# FOOD AND DEALGS ACT, 1955 (Cont.)

	20002	ALD	
Article Whet	ther Formal or Informal	Nature of Adulteration or Irregularity	Observations
Chocolate Confectionery (Milk Block, coffee flavouring)	Informal	Incorrectly described as "Milk Block", in that it was made from partly skimmed milk and not full cream milk.	New labels being used.
Chocolate Confectionery (Chocolate Cake Pipir	Informal ng)	Incorrectly labelled: would be more correctly described as chocolate flavoured.	New labels being used.
Chicken Pie (frozen)	Informal	Low meat content of 20 per cent.	Letter to Manufacturers.
Pork Sausages	Informal	Low meat content of 60 per cent.	Letter to Manufacturers.
Pork Sausages	Informal	Contained an excessive amount of fat.	Letter to Manufacturers.
Pork Sausages	Informal	Low meat content of 57 per cant.	Letter to Manufacturers.
Fork Sausages	Informal	Low meat content of 56 per cent.	Letter to Manufacturers.
Pork Sausages	Informal	Low meat content of 62 per cent.	Letter to Manufacturers.
Minced Beef Loaf, (canned)	Informal	Low meat content of 55 per cent.	Australian origin. No action.
Meat with Vegetables (canned)	Informal	Incorrectly labelled; it was considered that the description "Beef Milano" standing alone was neither the common nor usual name of the article.	Letter to Manufacturers. New Labels provided.
Pork Sausages	Informal	Low meat content of 59 per cent.	Letter to Manufacturers.
Pork Sausages	Informal	Low meat content of 62 per cent.	No action. Another sample was 67%.
Casserole Steak with gravy (canned)		Low meat content of 62 per cent.	Australian origin. No action.
Stewed steak with gravy (canned)	Informal	Low meat content of 69 per cent.	No action.
Meat with Vegetables (canned)	Informal	Incorrectly labelled; it was considered that the description "Beef Roma" standing alone was neither the common nor usual name of the article.	
Fork Sausages	Informal	Low meat content of 62 per cent.	No action.

# OTHER FOOD COMPLAINTS

#### Corn Flakes

A person complained of finding a piece of hard foreign matter in a packet of Corn Flakes. The analysis showed that it consisted of layers of maize starch with associated malt which had accumulated at some point in the process, over a period during which fairly active mould growth took place. A warning letter was sent to the Manufacturers.

#### Chocolate

A "twin bar" of chocolate cream was found to be infested with larvae of the "Ephestia Moth". The premises of the retailer and wholesaler were visited but found to be quite clean. The producer was notified but due to the labels not being date stamped very little progress could be made to find the cause. A warning letter was sent to the Manufacturers.

PROSECUTIONS FOR CONTRAVENTIONS OF FOOD HYGIENE (GENERAL) PEGULATIONS, 1960 There were no prosecutions under the above Regulations during the year.

	1 (9	

Premises used for :-

# Sale and/or Manufacture of Ice Cream

There were 10 new registrations for the sale of Ice Cream in sealed cartons, making a total of 166 premises registered at the end of the year for the sale of Ice Cream and 3 for its manufacture and sale.

# Preparation of Preserved Foods

There was one new registration making a total of 28 registered at the end of the year for the preparation or manufacture of preserved food. Periodic visits revealed no cause for criticism of hygiene standards and a satisfactory state of cleanliness was maintained in all the premises.

# Fish Frying

In all the 16 premises on the Register, a satisfactory state of cleanliness and hygiene was maintained.

# Cooking of Poultry and 'Hot Dogs'

There are 2 premises registered for the cooking of poultry and 1 for the sale of 'Hot Dogs'.

#### Series and the series and the series of the

- 72 7 Deeps ont over

#### hand and/or Manufacture of Los Grand

There when 50 and royl trailing for the sale of los trans, an evalod contants, maining a trial of 166 mentions in internet of the son of the year for the sale of los Green and 3 for the sameholder and sale.

abook Samaaosil in addamageri

There we are and an eventerated making a total of 2" restatement at the and of the poor for the proparation of tarned anter of proparted ford. Sectodia visits revealed no value for articles of balance standards and a satisficiency state of alamiliating was reinconting in all the provises.

is all the if produces on the Register, a solid and

'mark foll' has youling'i to walting"

There are 2 creaters replaced for the cooling of

# MEAT INSPECTION

100% meat inspection was again maintained at three small private slaughterhouses and the one large private slaughterhouse which caters for the meat requirements of 26 shops, 21 of these are in the Borough and 5 outside. Slaughtering for 5 businesses situated in neighbouring authorities is also carried out at these premises.

There are 13 shops in the Borough obtaining their meat from outside the Borough and where, I understand 100% meat inspection is carried out. These shops are periodically inspected under the Hygiene Regulations and at the same time meat is checked.

> Classified summary of inspections carried out by Meat Inspectors. Ante and post-mortem examinations of animals slaughtered - 18,958. Post-mortem examinations of animals dead in lairs - 3. Reinspections made after detentions ... - 29. Inspections of imported meats ... - 20. Inspections of meat killed outside the B<sub>0</sub>rough - 7. No. of cases notified by me under Diseases of Animals Act Nil.

#### Unsound Meat

The total weight of meat and offals condemned during the year was 5 tons 13 cwt.

During the year the Meat Inspection Regulations, 1963 were issued and came into force on 1st October, 1963.

The Regulations were intended to provide the means to give effect to the Governments long-standing intentions to ensure that all home-killed meat is inspected before it leaves the shaughterhouse.

The Regulations make it obligatory that all meat at slaughterhouses must be inspected and all meat inspected and passed as fit for human consumption must be marked. The Local Authorities may then make a charge for inspection and the period of notice of slaughter is extended from 3 hours to 24 hours.

The Regulations set down standard procedures for inspection which in the main follows the recommendations contained in Memo. 3/ Meat but the recommendations now become obligatory. With the more detailed inspection necessary it becomes essential that as far as possible every animal must be inspected at the time of slaughter and it has been found that nearly twice as much time must be given to meat inspection as previously which has again seriously depleted my already small inspectorial staff.


The Regulations also require that although only post-mortems are required authorities are asked to arrange for ante-mortem inspection wherever possible.

Articles 12 & 13 of the Regulations deal with methods of stamping of fit carcases and the maximum charge that Local Authorities can make for this inspection.

From the point of view of this Authority it was estimated that we were killing approximately the same number of animals for outside Authorities as we were importing. It was estimated that the time spent each week on meat inspection was equivalent to that of one Inspector. It was therefore justifiable to charge the maximum in each case which during 12 months would be approximately 75% of an Inspectors salary.

> The charges were fixed as follows:-Horse or Bovine Animal (other than calf) 2/6d. Fig or Calf ... 9d. Sheep, Lamb or Goat ... 6d. The Regulations provide that in two year's time no meat can be moved

from the Slaughterhouse before being stamped with the official mark of the Inspector and the Minister looks to Authorities to organise their inspection service so that no undue delay will result in the hold-up of supplies.



# Meat Inspection (Continued)

# Diseases of Animals Acts

No case arose during the year necessitating notification to the Diseases of Animals Inspector.

One sheep and one pig were found dead in lairage. Examinations were carried out as necessary to ensure that none of these animals had died of any notifiable disease.

The Slaughterhouses Act, 1958	
AND THE FAMILY AND AN ADDRESS AND ADDRESS AND ADDRESS ADDR	
Mas Clauchtenheurage (Uniciane) D. miletiane	
The Slaughterhouses (Hygiene) Regulations	
The Stauchtenhouse (Destantion of Cauchter) Destal ations	
The Slaughterhouses (Frevention of Cruelty) Regulations	
have designed a second state a second state of the second state of	

Since the advent of the above Regulations made thereunder a new standard for alaughterhouses both as regards premises and higher standards of cleanliness were introduced. Lack of legislation in the past always hindered the enforcement of higher bacteriological standards. The modern tendancy to get more animals slaughtered in the smallest possible time is doing a great deal to lower the standards and only continual close surveillance and almost constant admonition keeps things reasonable.

# Fascioliasis (Liver Fluke)

This parasitic infection continues to cause great loss and 110 bovine livers and 238 sheep livers were totally condemned. This does not take into consideration the very large numbers of livers that are only trimmed and of which no account is kept.

# Echinococcus

The incidence of this dangerous parasitic infection continues and a total of 95 cattle and 100 sheep were affected as compared with 86 cattle and 34 sheep in 1961. On the completion of the Tuberculosis Eradication Scheme I think that this is one sphere of animal husbandry where the Veterinary Officers might spend some time.

### Pneumonia

This again proved to be rife amongst pigs and out of a total of 5,269 pigs slaughtered 1,097 sets of lungs had to be condemned. This is no doubt due in some respects to the taking of warmly housed pigs on draughty lorries and then standing them in cold concrete sale pens for hours, but it is surprising how many herds are badly affected with virus pneumonia.

# Tuberculosis

The effects of the Tuberculosis Eradication scheme are now very well known and we were entirely free from bovine tuberculosis in cattle throughout the year but a small proportion of pigs continue to be affected.

# Cysticercus Bovis

Fourtoen cases of Cysticercus Bovis were detected during the year as compared with 26 last year. None of the cases was generalised but every carcase in which cysts were detected was treated in accordance with Memo. 3/ Meat i.e. freezing at 20°P for three weeks. This treatment was insisted upon in spite of some of the cysts found being degenerate es it has been frequently found that viable and degenerate cysts exist side by side in the same carcase.

# Appendix

Year 1963 Carcases and Offal inspected and condemned in whole or in part

	Cattle Excluding Cows and Calves	Cows	Calves	Sheep and Lambs	Pigs	Horses
Number killed (if known)	1,759	229	14	11,687	5,269	-
Number inspected	1,759	229	14	11,687	5,269	-
All diseases except Puberculosis & Cysticerci Whole carcases condemned Carcases of which some part or organ was condemned	- 335	- 91	-	<u>3</u> 920	1	-
Percentage of the number inspected affected with disease other than tuberculosis and cysticerci	19.0%	39.7%		7.9%	29.6%	_
Fuberculosis only: Thole carcases condemned	-	-	_	-	-	-
Carcases of which some part or organ was condemned	-	-	-	-	120	-
Percentage of the number inspected affected with tuberculosis	_	_	_	_	2.3%	_
Cysticercus Carcases of which some part or organ was condemned	13	1	-	-	-	-
Carcases submitted to treatment by refrigeration	13	1	-	-	-	-
Generalised and totally condemned	-	-	-	-	-	-

har and the alone it have been and and an analytical it' when an in far

MEAT CONDEMNED	Table 2		0,	CATTLE AND	CALVES					
Diseases	Carcases	Heads	Lungs	Hearts	Livers	Stomachs	Spleens	Kidneys	Intestines	Other parts
Actinobacillosis		7	1							
Actinomycocis		5	1							
Xanthosis				4						
Pheumonia			15							
Pericarditis				1						
Hydatid cysts			128	1	95		7			
Fascicliasis			8		110					
Bacterial necrosis					1					
Telangiectasis					29					
Peritonitis					1	1	3		1	
Pyaemia		3	8		80	3	1			2 diaphragms 5 lb. flank
Hydronephrosis								+		
Bruising		1								1 cheek
Fat necrosis								1		58 lb. fat
Cysticercus bovis		3		10						1 diaphragm
Carcinoma					1					
Mastitis										7 udders
Contamination		2	24				+			
Emphy sena			1							
Interstitial myosítis										1 diaphragm
TOTALS		21	186	13	317	4	12	2	4	

- 29 -

The second is a second in the second in the second is a second is second is a second is a second is a second is a second						
				Thursday .		

	MEAT CONDEMNED Year 1963	Table 2		031	SHEEP						
	Diseases	Carcases	Heads	Lungs	Hearts	Livers	Stomachs	Spleens	Kidneys	Intestines	ther parts
-	Muelleriasis			422							
	Pneumenia &c.			200							
	Pericarditis				7						
-	Hydatid Cysts			104		100					
	Fascicliasis					238					
-	Pyaemia			3		3					? Phank;
-	Peritonitis					2	1	-		1	
1	Melanosis		+	+	1						11 oredtr.
30	Cysticercusiis										1 omentum
	Adenoma			4							
1	Bacterial Necrosis					4					
-	Hydronephrosis								2		
	Abscesses			+	1	6					
_	Cysticercus Ovia				2						
	Moribund	2	2	2	2	2	2	2	4	2	
	Fat Necrosis										6 lb. fat
	Died in lairage	1	+	+	4-	1	+	-	2	-	
_	Contamination		+	37							
	TOTALS	3	5	772	14	353	4	14	89	4	

- 30 -

- .

Ale alla total					

	Other parts											2 hindqtrs. 3 lb. perk	feet&hcoks & shoulder & leg	neok end	2 udders		
	Intestines (	21								24		CI KUY	1	<u>a</u>	3	1	48
	Kidneys										95					2	52
	Spleens							2		15						t.	18
	Stomachs	-								19		+				4	22
PIGS	Livers	3				208	+	106	13	63		10				+	405
	Hearts			166								2				1	169
	Lungs		1097		80			7				23				+	1187
	Heads	104										5		+		-	108
Table 2	Carcases															+-	4
MEAT CONDEMNED	Diseases	Tuberculosis	Pneumonia &c.	Pericarditis	Congestion	Cirrhosis	Fatty Infiltration	Hydatid Cysts	Ascarides	Peritonitis	Hydronephrosis	Fyaemia	Arthritis	Bruising	Mastitis	Dead in lairage	TOTALS

- 31 -

								. 21

# Meat and Other Food Inspection (Continued)

Twenty-three visits to shops etc. were made in connection with the inspection of foodstuffs, and the following items were condemned as unfit for human consumption:-

Canned Foods		No. of Tins
Evaporated Milk	 	11
Fish	 	32
Fruit	 	359
Meat	 	148 (472 lb.)
Omnge Juice	 	9
Vegetables	 	43
Cream	 	8
Creamed Rice	 	
Grapefruit Juice	 	3 5
Marmalade	 	ī
Mixed Grill	 	1
Baked Beans	 	24
Creamed Sago	 	1
Peas	 	8
Fruit Juice	 	7
Other Foods		
Pickled Onions	 	1 jar
Salad Cream	 	1 jar

### Method of Disposal

Meat: Collected daily by recognised processing firms and used for the manufacture of by-products.

Other Collected, as required, by Council vehicles and disposed of by Food: controlled tipping under supervision.

# SLADGHTER OF ANLIALS ACT, 1958

Under the Slaughter of Animals Act, 1958 18 licences were renewed during the year.

#### VERMIN INFESTATION

10 premises were effectively treated for vermin infestation. In 8 other instances insecticides were issued and advice given.

27 wasps' nests were destroyed.

# COMMON LODGING HOUSES

There are no Common Lodging Houses registered in the Borough.

# OUTWORKERS

The names of 7 outworkers were notified, 4 of whom resided outside the Borough.

#### (bound for ) made and book will be the

he introduce of fordatify, and the following their vare conformed as inclu-

about mailed

times fairs

-----

and the could assess boulded to be written before as

they . Sollastal, as seculated, he Council valuations and Slapane' of he

121 (20) (12) IZ (10) (10) (10)

anne exercise the oliverplan of anisals int, 1995 13 literary ware

TOTOLOGICAL DISCOUT

In it other ingtances thereating and the information for the second defense that

. ...... acata ware dostarged. .

interes are no freezen lot in this interest regimerred in the buryo

BEIGHDENO.

The more all a more all a scheduler and pathood, 4 of shee seal (a

- 100 -

# WATER SAMPLING

# Public Supplies

105 bacteriological samples of Town Water were submitted for examination, and without exception the results proved to be excellent.

2 chemical samples were also found to be satisfactory.

		LOW LEVEL No. 1	HIGH LEVEL No. 2	
Phys	ical Characters	Clear,odourless pH 7.5	Clear, odourless pH 7.2	
Chemical Examination in parts per	n (Results expressed million)			
Solids in Suspensio		-	-	
Solids in Solution	(dried at 180°C.)	415	665	
Solids in Solution	after ignition	255	470	
Chlorine present as		43	67	
Hardness - Non-Carb	onate	108	180	
Hardness - Carbonat	e	156	220	
Hardness - Total		264	400	
Ammoniacal Nitrogen		0.01	0.01	
Albuminoid Nitrogen		Trace	Trace	
Nitrate Nitrogen		9.8	14.4	
Nitrite Nitrogen		NIL	NIL	
Oxygen absorbed in	4 hours at 27°C.			
(N/80 Perman	ganate)	0.10	0.20	
Toxic Metals		None detect	ed None detected	
Residual Chlorine	Free			
	Combined			
	Total	0.01	0.02	

The supplies were satisfactory as to quantity. They are not liable to plumbo solvency, but periodically are matted for lead contamination.

The approximate number of houses supplied from the MAIN direct to houses in the Borough was 15,119. Only three houses are supplied by means of standpipes. Two of the houses served are included in the Councils' demolition programme.

# Swimming Baths

The Corporation swimming baths comprise one covered pool and one outdoor pool. They are inter-connected, so giving the users a choice of either.

The pools measurements are: -

Indoor Pool 25 yds. x 10 yds., with a depth of 6 ft. to 3 ft. 6 ins. Outdoor Pool 33 yds. x 10 yds., with a depth of 10 ft. to 3 ft. 6 ins. both baths being heated by Calorifiers.

The source of supply is from a private well, the water being chlorinated in the rising main to a storage tank, from which the baths are filled. The water is filtered and again chlorinated during use, thus ensuring double treatment. There is complete change-over of water in the indoor pool every four hours, and every six hours in the outdoor pool.

The chlorination plants are of Wallace and Tierman manufacture, and the filtration plant is by Paterson.

During the year 156 (103 bacteriological and 53 chemical) samples of water from the swimming baths were submitted for examination, all of which proved to be satisfactory.

It is again pleasing to record that a high standard of cleanliness was in evidence at the Baths throughout the year.

- 33 -

### RATS AND MICE INSTRUCTION

One hundred and ninety-nine complaints were received this year as opposed to 160 in 1962 and 174 in 1961.

A summary of the work carried out by the Rodent Officer during the year is set out below.

Type of Property	No. of Premises Infested	No. of Treatments & Re-treatments	No. of Inspections & Re-inspections	Infes Rats	Mice
Local Authority	16	21	49	10	6
Dwelling Houses	158	166	678	121	37
Business and Industrial Premis	ses 14	16	48	11	3
Agricultural Premises	1	1	5	1	-
	189	204	780	143	46

Treatment of the sewers was also carried out. No infestation was found.

A total of 1,600 rats and 500 mice was the estimated number destroyed in the Borough throughout the year.

#### PETROLEUM ACTS

90 licences were issued as follows: -

80 to store Petroleum Spirit only

- 2 to store Fetroleum Spirit and Cellulose
- 1 to store Petroleum Spirit and Carbide of Calcium
- 4 to store Cellulose only
- 3 to store mixture of Petroleum Spirit.

These licences authorised the storage of 153,770 gallons of Petroleum, 112 lb. of Carbide of Calcium, 460 gallons of Cellulose, and 72 gallons of Petroleum mixture.

Licence fees amounted to £70. 15. 0.

#### TUBERCULOSIS AFTER-CARE

The Members of this Committee comprise representatives from the Borough Council, the County Medical Officer's Department, the Regional Hospital Board (represented by Chest Physician), W.V.S., the Nursing Association, and your Health Department.

Grants of free milk were made to 17 patients, and one family was rehoused during the year.

The Committee's Welfare Fund was contributed to by various donors, and as Hon. Secretary I would like to express the Committee's grateful appreciation of this support which helps considerably in the provision of Christmas food parcels or fuel to patients in particular need.

#### NOTO STREET NOTO STREETS OF STREETS

a tree and havinger and annihigen active tents for ladited and

A summer of the anti- suisted but he the motors officer with

brand ear and a build of the berries cals are arong and To tousinet

In the support thread of 1,600 ants and 300 alos ups the estimated quality destroyed

#### PULLEUM AUTO

- senolio: at himsel when and control OP\_

0 te sime Petrolaus Spirit miy 2 to etme Setrelaus Spirit ma Celhilone 7 to etme Petroleus Spirit and Carbile of Cal 6 for store Seilulone only

Aintro analogical in branksis entries of 7

Tetrolows, 112 le. of the bid of Calelan, 460 galleds of Callulage, and 72 gallows of Stateslaws, 112 le.

ALANDON SAMA MININARY TO ITA 15. 0.

#### ISTAD-SPIPER EXHAUSTERIE IN

berruch Council, the Charles of Ada Countilies adapties representatives they the Source (seares and to Charle Frontoine), C.F.A. (the Northag Anapolation, and rows Howith ar strand.

in the second of free ally nerve and to 17 publicity, and one functor an

ers as hon. Secretary 1 route him has been contributed to by virtous douter arrestillon of this support which halls contributedly for the provision of - Contenant for oursels or fuel to pictures in purificular mode.

# CLEAN AIR ACT. 1956

### Industry

Progress continues to be made in the elimination of industrial smoke in the Borough, improvements are continually being achieved and my thanks must go to those industrialists in the town who have shown their willingness to co-operate to the full to rid the atmosphere of industrial pollution.

In 1957 there were in the Borough 30 hand-fired furnaces burning bituminous coal, but with persuasion most of these have now gone, replaced by mechanical stokers or oil burning apparatus and now only 6 of these installations remain, all of which are amall.

During the year attention was paid to the Iron Foundries which as an industry appeared to be lagging behind in its efforts to get rid of pollution. The number of cupolas (all cold blast type) in the Borough is 14 of which 5 are fitted with wet type grit arrestors and the remainder the dry type. All the larger type installations should in my opinion have wet type arrestors and efforts are being made in this connection at the end of the year.

# Height of Chimneys - Section 10 Clean Air Act, 1956

Considerable difficulty is being met in the enforcement of the provisions of the above Section which states: -

> "Where plans for the erection or extension of a building outside the administrative county of London, other than a building used or to be used wholly for one or more of the following purposes, that is to say as a residence or residences, a shop or shops, or an office or offices, are in accordance with building byelaws deposited with the local authority and the plans show that it is proposed to construct a chimney for carrying smoke, grit, dust or gases from the building, the local authority shall reject the plans unless they are satisfied that the height of the chimney as shown on the plans will be sufficient to prevent, so far as practicable, the smoke, grit, dust or gases from becoming prejudicial to health or a nuisance having regard to:-

- (a) the purpose of the chimney;
- (b) the position and description of buildings near thereto;
- (c) the levels of the neighbouring ground; and
- (d) any other matters requiring consideration in the circumstances."

Thile this provision is of help to local authorities so far as it goes, I am of the opinion that its shortcomings as an adequate means of control can be summarised as follows:-

- (a) plans may be submitted for a factory showing no chimneys whatsoever. Subsequently when the Byelaws plans are passed no question of chimney height can arise;
- (b) chimneys may be erected or installed in circumstances where there is no building operation which requires plans to be submitted to the local authority for byelaw approval;
- (c) there is no power to impose conditions to ensure that the chimney to which the local authorities approval has been given is only used in connection with the purpose for which it was designed;
- (d) similarly, there is no power to impose conditions to secure the proper maintenance and continuing efficiency of the chimney;
- (e) the existing provision does not apply to offices, shops, flats or other residential development; and
- (f) there is insufficient power to deal with existing chimneys which as a result of new development in surrounding areas

become a source of nuisance. These defects are, I believe, of a sufficiently serious nature as to warrant amending legislation.



### Prior Approval of Furnaces

Section 3(1) of the Act contains the very valuable provision that all new furnaces shall be, as far as practicable, capable of being operated continuously without emitting smoke.

The Section further states that any furnace installed in accordance with plans and specifications submitted to and approved by the local authority shall be deemed to comply with the provision of the above mentioned sub-section (1). It further states that a person intending to install a furnace with a maximum heating capacity of more than 55,000 British Thornel Units perhour shall give notice to the local authority.

This Section is most valuable as it does impress upon Architects, Engineers and Works Managers that the production of unnecessary smoke is a serious offence.

During the year four notifications were received: -

Solid Fuel burning apparatus 61,000 B.T.U's per hour.
 Oil fired (35 sec. Redwood) 500,000 B.T.U's per hour.
 Oil fired (35 sec. Redwood) 300,000 B.T.U's per hour.
 Oil fired (35 sec. Redwood) 270,000 B.T.U's per hour.

#### Smoke Control Areas


During this year the implementation of the above Act began to show some progress. Very little difficulty was experienced with the first seventeen areas which became operative on the 1st October, 1963. They comprised 1,366 private houses, 618 Council houses and the total area covered was 427 acres.

On 2nd January, 1963 the Council made the 18th Order (Grange Lane) which consisted of some older development and covered an area of 140 acres. The area consists of 26 private houses, two schools, the whole of Stevens Park Wollescote, Wollescote House, Wollescote Hall and Lodge, Lye Cemetery and Cemetery House. Plans have been submitted showing 214 plots for development but further areas of land in the area are intended for house building which could bring up the total number of houses to at least 500 in the next few years. The Order becomes operative on 1st July, 1964.

On 29th April, 1963 the Council made the 19th Order (Pedmore Lane) which consists of an area of 190.7 acres bounded by Pedmore Lane, Hagley Road and the Borough boundary. The area consists of 36 private houses, one Public House, Pedmore Cricket Club, Pedmore Church, Farm buildings and Scout Hut. The area comes into force on 1st October, 1964.

The following is a list of roads, together with numbers of all houses included in the above mentioned 19 areas: -

Name of S	treet		Nos. of Houses	Area No.	
Ash Grove			Nos. 1 - 17 consec. (No. 12A instead of No. 13)	7	
Bank Farm Close			Nos. 1 - 22 consec. (Excluding No. 13	2	
Beacon Rise			All houses	18	
Beech Road Estate			107 dwellings plus other in	13	
			Valley Road extension		
Birch Gate			Nos. 1 - 73 : 2 - 48.	8	
Brackendale Way			All houses	18	
Bredon Avenue			Nos. 1 - 47 : 2 - 50A.	6	
Brook Hollo Jay			Nos. 8 and 10.	8	
Broughton Road			Nos. 9 - 31 : 10 - 40.	2	
Buckbury Close			Nos. 1 - 10 consec.	2	
Cemetery Road			Nos. 52 - 58.	11	
Jone Cord Troug			No. 114A.	18	
Cochrane Close			Nos. 1 - 16 consec.	19	
Cobham Road			Nos. 1 - 19 : 2 - 16.	5	
College Road			Nos. 1 - 4 consec.	16	
Compton Road			Nos. 1 - 95 : 2 - 122.	2	
Cornwall Road			Nos. 1 - 55A : 2 - 52P.	12	
Croftwood Road			All houses	12 18 6	
Crowle Drive		••••	Nos. 2 - 6	0	



Name of Street         Nos. 1 - 45 : 2 - 44.         Area No           Derwer Cressont         Nos. 1 - 75 : 2 - 46.         2           Derwer Cressont         Nos. 1 - 17 : 15 - 25 : 41.         2           Eton Drive         Nos. 1 - 17 : 15 - 25 : 41.         2           Parwer Road         Nos. 1 - 11 : 15 - 25 : 41 51 : 2-2815         5           Parlaidal Rise         Nos. 2 - 55 : 1 - 11 : 15 - 29.         10           Pristlaida Lane         Nos. 43 - 54. consec.         5           Francistor         Nos. 65 - 54. consec.         5           Grange Lane         Nos. 65 - 100 and "The Oct".         18           Hagley Road         Nos. 59 - 107 and "The Oct".         19           Nos. 311 - 325A : Nos. 327 - 357.         1         10           Han Lane         Nos. 1 - 15 : 18 - 24.         16           Hardwick Way         Nos. 1 - 17 consec. (Excluding No. 13) 11         Nos. 1 - 17 consec. (Excluding No. 13) 11           Ningsway         Nos. 1 - 15 : 2 - 46.         2         166 - 24.6.           Lightwoods Road         Nos. 1 - 15 : 2 - 46.         15         14.6 - 14.8.           Lightwords Road         Nos. 1 - 15 : 2 - 46.         14.1 plots to b davaloped.         5           Lightwords Road         Nos. 1 - 55 : 2 - 46.         1	Smoke Control Areas		.)		
Drew Creasent          Nos. 1 - 70 : 2 - $k$ 2           Etom Drive         Nos. 1 - 10 : consoc.         2           Parkriald Rige         Nos. 2 - 59 : 1 - 11 : 15 - 25 : 14 - 51 : 2-28.15         5           Parknads Drive         Nos. 2 - 59 : 1 - 11 : 15 - 25 . 10         5           Parkada Park         Nos. 2 - 59 : 1 - 11 : 15 - 25 . 10         5           Parkada Park         Nos. 43 - 54 consoc.         5           Parkada Park         Nos. 59 - 107 and "The Cot".         18           Hagley Road         Nos. 528 - 20.0         10           Bringe Lane         Nos. 528 - 20.0         10           Probey Arms Nos. 327 - 357.         18         10           Han Lane         Nos. 1 - 15 A : 18 - 24.         16           Nos. 7 - 9 and "Ercockfield".         2         No. 119.           Hanbury Hill         Nos. 2 - 55 : 12 - 45.         11           Kingsway         Nos. 1 - 15 : 2 : 2 - 55 : 12 - 156.         11           Kingsway         Nos. 1 - 14 : 12 : 25 : 55 : 2 - 45.         11           Links Drive         Nos. 1 - 15 : 2 : 2 - 55 : 12 - 156.         14           Links Drive         Nos. 1 - 25 : 2 - 45.         14           Harbury Hill         Nos. 1 - 12 : 12 - 55 : 13 : 165 - 24.5.         <		reet			ea No.
Eton Drive        Nos. 1 - 10 consc.       5         Pairfield Rise        Nos. 1 - 11 : 15 - 25 : 14 - 51 : 2 - 26.15         Pairfield Rise        Nos. 2 - 95 : 1 - 11 : 15 - 29.       10 = 10 - 210 eothers.         Perindle Park        Nos. 2 - 95 : 1 - 11 : 15 - 29.       10 = 10 - 210 eothers.       5         Perindle Park        Nos. 2 - 95 : 0 - 10 - 210 eothers.       5         Pir Grove        Nos. 30 - 320.       10         Pire Grove        Nos. 30 - 320.       10         Mos. 31 - 255 : Nos. 327 - 357.       Nos. 31 - 255 : Nos. 327 - 357.       10         Ham Lane        Nos. 1 - 17 conset. (Scoluding No.13) 11       10         Nos. 1 - 17 conset.        166.12 : 1       166         Hay Green        Nos. 1 - 17 conset. (Scoluding No.13) 11       11         Lingbravde Scod        Nos. 1 - 15 : 2 - 45.       11       116A - 24.6         Linke Drive        Nos. 1 - 17 conset. (Scoluding No.13) 11       11         Linke Drive        Nos. 1 - 15 : 2 - 45.       11       116A - 24.6       11         Linke Drive        Nos. 1 - 17 conset.       15       12 <t< td=""><td></td><td></td><td>•••</td><td></td><td></td></t<>			•••		
Drew Read          Nos. 9 = 23 : 10 - 40 24ug others.         2           Pairfield Hase          Nos. 1 - 11 : 15 - 25 : 14 - 51 : 2-2815           Parlands Drive          Nos. 2 - 55 : 1 - 11 : 15 - 25 . 10           Field Lane          Nos. 35 - 107 and "Lip - 25 . 10           Field Lane          Nos. 35 - 107 and "The Cot".           Hagley Road          Nos. 320 - 324.           The State          Nos. 327 - 357.           Has Lane          Nos. 14 - 45.            Nos. 14 - 45.         1           Has Lane          Nos. 15 - 157 . 105.           Hardudk Way          Nos. 1 - 17 consec.         150.           Hardudk Way          Nos. 1 - 157 consec.         155.           Hardudk Way          Nos. 1 - 55 : 2 - 45.         16           Lightwoods Road          Nos. 1 - 55 : 2 - 45.         11           Lightwoods Road          Nos. 1 - 57 : 12 - 45.         14           Lightwoods Road          Nos. 1 - 51 : 2 - 45.         14           Lightwoods Road          Nos. 1 - 51 : 2 - 45.         14					
Patrial Rise       Nos. 1 = 11 : 15 - 25 : 14 - 31 : 2 - 28.1;         Parlands Drive       Nos. 2 - 58 : 1 - 11 : 15 - 29. 15         Pield Lame       Nos. 43 - 54 consec.         Pisod Lame       Nos. 16 - 30. 15         Pir Grove       Nos. 29 - 107 and "The Cot". 18         Haglay Road       Nos. 29 - 107 and "The Cot". 18         Haglay Road       Nos. 13 - 155 : 108. 327 - 357.         Han Lane       Nos. 13 - 155 : 18 - 24. 10         Nos. 14 - 46.       1         Nos. 79 and "Brookfield". 2       16         Nos. 77 - 9 and "Brookfield". 2       16         Hardwick Way       Nos. 15 - 155 : 2 - 46. 21         Lightwoods Road       Nos. 1 - 155 : 2 - 46. 21         Linke Drive       Nos. 1 - 155 : 2 - 46. 21         Linke Drive       Nos. 1 - 155 : 2 - 46. 13         Linke Nave       Nos. 1 - 155 : 2 - 46. 14         Linke Drive       Nos. 1 - 155 : 2 - 46. 14         Linke Drive       Nos. 1 - 155 : 2 - 46. 15         Linke Drive       Nos. 1 - 155 : 2 - 46. 15         Linke Drive       Nos. 1 - 14 consec. 15         Nortal Kand					
ParLands Drive        No. 2 and adjoining bunglas.       5         Piendale Park        Nos. 3 5 1 - 11 : 15 - 29.       10         Pield Lane        Nos. 45 - 54. consec.       15         Pir Grove        Nos. 59 - 107 and "The Cot".       16         Angley Road        Nos. 59 - 107 and "The Cot".       16         Hagley Road        Nos. 526 - 340.       10         "Foley Arms" Nos. 520 - 324.       10       10       10         "Foley Arms" Nos. 520 - 324.       10       10       10         Nos. 11 - 12551 : Nos. 327 - 357.       10       10       10         Han Lane        Nos. 1 - 17 consec.       11       156.         Handuck Way        Nos. 1 - 15 consec.       156.       11         Hingsway        Nos. 1 - 15 consec.       156.       11         Liphtwoods Road        Nos. 1 - 16 consec.       156.       11         Norta Consect Road        Nos. 1 - 25 consec.       12       130       156.         Mayer Arwenue        Nos. 1 - 26 consec.       2       130       130       130         Mayer Arwenue <t< td=""><td></td><td></td><td></td><td></td><td></td></t<>					
Perndlab Fark          Nos. 2 = 55, 1 - 11 : 15 - 29.         10           Pield Lane          Nos. 16 = 30.         5           Pir Grove          Nos. 16 - 30.         17           Grange Lane          Nos. 59 - 107 and "The Cot".         10           Haglay Road          Nos. 328 - 340.         10           "Book 311 - 2253 : Nos. 327 - 357.         10         10           Han Lane          Nos. 13 - 155 : 18 - 24.         10           Hardwick Way          Nos. 12 - 155 : 18 - 24.         11           Hardwick Way          Nos. 1 - 17 consec. (Excluding No.13)         11           Lightwods Road          Nos. 1 - 155 : 2 - 45.         2           Linden Drive          All plots to be developed.         5           Lightwods Road          Nos. 1 - 15 : 2 - 40.         14           Navern Avenue          Nos. 1 - 16 consec.         15           Mayfair          Nos. 1 - 14 consec.         15           Mayfair          Nos. 1 - 14 consec.         15           Mayfair          Nos. 7 - 6 88.         12					
FieldLane        Nos. 16 - 50.       5         Grange Lane        No. 21.       17         Haglay Road        Nos. 32 - 107 and "The Cot".       18         Haglay Road        Nos. 33 - 320.       10         "Bolay Arms" Nos. 320 - 324.       19       10       10         Nos. 314 - 255A: Nos. 327 - 357.       10       10       10         Hambury Hill        Nos. 14, -46.       1       10         Harduck Way        Nos. 1 - 17 consec. (Excluding No.+13)       11         Kingsway        Nos. 1 - 15 consec. (Excluding No.+13)       11         Kingsway        Nos. 1 - 15 consec.       156A - 24A.       15         Lightwoods Road        Nos. 1 - 15 consec.       155       14A consec.       155         Lightwoods Road        Nos. 1 - 132 consec.       15       14A consec.       15         Mayran Avenue        Nos. 1 - 23 consec.       14       14       16         Mayran Avenue        Nos. 1 - 30 at 18 - 44 plus others.       16         Mayran Avenue        Nos. 1 - 27 consec.       17 and 42         Pedmore Eane					
Pir Grove        Nos. 76       50.         Grange Lane        Nos. 59 - 107 and "The Cot".       16         Hagley Road        Nos. 59 - 107 and "The Cot".       16         Hagley Road        Nos. 59 - 107 and "The Cot".       16         Ham Lane        Nos. 51 - 225A : Nos. 527 - 357.       10         Ham Lane        Nos. 7 - 9 and "Brookfield".       2         Hardwick Way        Nos. 7 - 9 and "Brookfield".       2         Hardwick Way        Nos. 1 - 17 consec.       156A - 246.         Lightwoods Road        Nos. 1 - 15 : 2 - 56 plus others       2         Lightwoods Road        Nos. 1 - 15 : 2 - 56 plus others       2         Malvern Avenue        Nos. 1 - 13 consec.       15         Mayolo Drive        Nos. 1 - 23 consec.       2         Mayron Road        Nos. 5 - 75.       15       0         Nortolk Road        Nos. 5 - 75.       15       0         Nortolk Road        Nos. 5 - 75.       15       0         Nortolk Road        Nos. 5 - 75.       15       0					
Grange Lane       No. 21.       No. 22.       17         Hagley Road       Nos. 59 - 107 and "The Cot".       18         Hagley Road       Nos. 280 - 320.       19         Ham Lane       Nos. 44 - 46.       1         Ham Lane       Nos. 44 - 46.       1         Ham Lane       Nos. 14 - 16.       1         Hanbury Hill       Nos. 13 - 15A : 16 - 24.       6         Hardwick Way       Nos. 1 - 17 connece. (Excluding No. 13)       1         Nos. 1 - 17 connece. (Excluding No. 13)       1       1         Lightwoods Road       Nos. 1 - 55 : 2 - 46.       2         Links Drive       Nos. 1 - 155 : 2 - 56 plus others.       1         Haydata Avenue       Nos. 1 - 25 : 2 - 2 - 56 plus others.       1         Maydata       Nos. 1 - 21 : 2 - 40.       1         Maydata       Nos. 1 - 21 : 2 - 40.       1         Maydata       Nos. 53 - 75.       0 consec.       2         Osmaston Road       Nos. 1 - 21 : 2 - 40.       1       1         Norfolk Road       Nos. 57 - 75.       0 consec.       1         Osmaston Road       Nos. 1 - 21 : 2 - 40.       1       1         Norfolk Road       Nos. 57 - 2 (Excluding No. 13)       1       1 <td></td> <td></td> <td></td> <td></td> <td></td>					
Grange Lane        Nos. 59 - 107 and "The Cot".       16         Hagkey Road        Nos. 320 - 324.       19         Ham Lane        Nos. 311 - 3253.: Nos. 327 - 357.       19         Ham Lane        Nos. 11 - 3253.: Nos. 327 - 357.       10         Hambury Hill        Nos. 7 - 9 and "Brookfold".       2         Hardwick Way        Nos. 15 - 15A : 16 - 24.       16         HigtGreen        Nos. 1 - 17 consec.       156A - 24.6.         HigtGreen        Nos. 1 - 15 : 2 - 46.       16         Lightwoods Road        Nos. 1 - 16 consec.       13         Lightwoods Road        Nos. 1 - 155 : 2 - 46.       2         Linke Drive        Nos. 1 - 25 consec.       13         Alvern Avenue        Nos. 1 - 25 consec.       12         Mayole Drive        Nos. 1 - 23 consec.       12         Mayote Drive        Nos. 5 - 75.       15         Osmaston Road        Nos. 5 - 75.       15         Osmaston Road        Nos. 5 - 75.       15         Osmaston Road        Nos. 5 - 75.       16 <td>FIF Grove</td> <td></td> <td></td> <td></td> <td></td>	FIF Grove				
Hagley Road        Nos. 328 - 340.       10         Woley Arms Nos. 320 - 324.       19         Nos. 311 - 325A : Nos. 327 - 357.       10         Han Lane	Common Tana				
Ham Lane"Poley Arms" Nos. 320 - 324.19Ham LaneNos. 31 - 325A : Nos. 327 - 357.1Hanbury HillNos. 7 - 9 and "Brookfield".2Hardwick WayNos. 12 - 15A : 16 - 24.16Hardwick WayNos. 13 - 15A : 16 - 24.16HigtwayNos. 1 - 17 consec.(Excluding No. 13) 11Lightwoods RoadNos. 1 - 15 : 2 - 46.2Lightwoods RoadNos. 1 - 16 : 22.5Links DriveNos. 1 - 15 : 2 - 56 plus others2Lychgata AvenueNos. 1 - 32 consec.2Malvern AvenueNos. 1 - 23 consec.2Mayrola DriveNos. 1 - 23 consec.2Mayrola DriveNos. 56 - 75.15Casaston RoadNos. 7 - 70 and 42.12Pedmore Hall LaneNos. 5 - 75.13Casaston RoadNos. 1 - 14. (Excluding No. 13) consec.19Pedmore LaneNos. 1 - 14. (Excluding No. 13) consec.19Pedmore LaneNos. 1 - 17 consec.7Triory RoadNos. 1 - 17 consec.7Prine WalkNos. 1 - 19. (Excluding No. 13) consec.9Pedmore LaneNos. 1 - 17 consec.7 <tr< td=""><td></td><td></td><td></td><td></td><td></td></tr<>					
Ham Lane       Nos. $311 - 325A : Nos. 327 - 357.$ Hambury Hill       Nos. $7 - 9$ and "Brookfield".       2         Hanbury Hill       Nos. $13 - 15A : 18 - 24.$ 6         Hardwick Way       Nos. $1 - 17$ consec. (Excluding No.13)       11         Kingsway       Nos. $1 - 17$ consec. (Excluding No.13)       11         Lightmods Road       Nos. $1 - 55 : 2 - 46.$ 2         Lightmods Road       Nos. $1 - 55 : 2 - 46.$ 2         Lightmods Road       Nos. $1 - 15 c - 246.$ 2         Lightmods Road       Nos. $1 - 55 : 2 - 46.$ 2         Lightmods Road       Nos. $1 - 25 c consec.$ 15         Lychgate Avenue       Nos. $1 - 45 : 2 - 56$ plus others.       6         Malvern Avenue       Nos. $1 - 25 c consec.$ 15         Mayfair       Nos. $1 - 25 c consec.$ 14         Norton Road       Nos. $78 - 88.$ 12         Norton Road       Nos. $1 - 14$ (Excluding No. 15)       19         Fedmore Hall Lane       Nos. $1 - 14$ (Excluding No. 15)       19         Fedmore Lane       Nos. $1 - 17 consec.       9         Pine Walk       Nos. 1 - 17 consec.       9         Rectory Road       Nos. 1 - 17 consec.       9         $	hagiey Road				
Han Lane        Nos. $\mu = 46$ .       1         Nos. 7 = 9 and "Brookfield".       2         Nos. 19.       19         Hardwick Way       Nos. 15 = 15A : 18 = 24.       6         Hardwick Way       Nos. 15 = 173 : 18 = 137A : 60 = 118 : 12       156A = 245.         Lightroods Road       Nos. 1 = 55 : 2 = 165.       2         Lightroods Road        Nos. 1 = 55 : 2 = 165.       2         Lightroods Road        Nos. 1 = 15 care 6.       2         Lightroods Road        Nos. 1 = 55 : 2 = 165.       2         Lightroods Road        Nos. 1 = 15 : 2 = 56 plus others       2         Lychgate Avenue        Nos. 1 = 23 consec.       18         Malvern Avenue        Nos. 63 = 75.       18         Mortolk Road        Nos. 63 = 75.       13         Osasston Road        Nos. 1 = 14, Excluding No. 13)       19         Pedmore Lane        Nos. 1 = 27 (Katuding No. 13)       19         Pedmore Lane        Nos. 1 = 17 consec.       7         Prine Walk        Nos. 1 = 17 consec.       7         Prine Walk        Nos. 1 = 17 consec.       <					19
Nos. 7 - 9 and "Brookfield".       2         Hanbury Hill	Ham Lana				
Manbury Hill       No. 119.       19         Hardwick Way       Nos. 13 - 15A : 18 - 24.       6         Hardwick Way       Nos. 1 - 17 consec. (Excluding No.13) 11       15A : 18 - 24.       6         Hardwick Way       Nos. 1 - 17 consec. (Excluding No.13) 11       15A : 20 - 118 : 12       15A - 245.         Lightroods Road       Nos. 1 - 55 : 2 - 165.       2       15A - 245.       15A : 10 - 118 : 12         Lightroods Road       Nos. 1 - 55 : 2 - 165.       2       15A : 16 - 118 : 12       15A : 16 - 118 : 12         Lychgate Avenue       Nos. 1 - 15 : 2 - 56 plus others       2       15A : 16 - 145 : 2 - 56 plus others       2         Malvern Avenue       Nos. 1 - 14 : 0 consec.       18 : 10 : 13 : 12 : 12 - 160.       14         New Farm Road       Nos. 78 - 88.       12       15 : 12 - 160.       14         New Farm Road       Nos. 78 - 88.       12       16 : 12 : 27 : 13 : 0 : 13 : 13 : 13 : 13 : 13 : 13	110m Tetto				17.2
Hanbury Hill        Nos. 12.       16         Hardwick Way       Nos. 13 15A.: 18 24.       6         Hay Green       Nos. 1 17 consec. (Excluding No.13) 11         Hingsway       Nos. 1 17 consec. (Excluding No.13) 11         Lightroods Road       Nos. 1 155.: 2 45.       2         Lightroods Road       Nos. 1 155.: 2 45.       2         Lightroods Road       Nos. 1 14 consec.       15         Lychgate Avenue       Nos. 1 125 consec.       2         Malvern Avenue       Nos. 1 23 consec.       2         Mayfair       Nos. 1 23 consec.       2         Mayrar Road       Nos. 1 23 consec.       2         Mayrole Drive       Nos. 1 23 consec.       2         New Parm Road       Nos. 63 - 75.       13         Norton Road       Nos. 78 - 88.       12         Norton Road       Nos. 5 - 27 (Excluding No. 13) consec. 3       19         Pedmore Lane       Nos. 7 - 14 (Excluding No. 13) consec. 3       19         Pedmore Lane       Nos. 1 - 14 (Excluding No. 13) consec. 3       19         Pedmore Vand fal., Wow house and New       bungalow.       19         Pedmore Sall Lane       Nos. 1 - 17 consec.       7         Priory Road<					
Hardwick Way        Nos. 13 - 15A : 18 - 24       6         Hay Green        Nos. 5 - 73 : 79 - 137A : 60 - 118 : 12         Lightway        Nos. 5 - 73 : 79 - 137A : 60 - 118 : 12         Lightwoods Road        Nos. 1 - 55 : 2 - 45.       2         Linden Drive        All plots to be developed.       5         Linden Drive        Nos. 1 - 45 : 2 - 56 plus others       2         Malvern Avenue        Nos. 1 - 45 : 2 - 56 plus others       2         Malvern Avenue        Nos. 1 - 23 consec.       2         Mayrole Drive        Nos. 1 - 27 (consec.       13         Oston Road        Nos. 78 - 88.       12         Podmore Court Road        Nos. 1 - 14. (Excluding No. 13)       19         Pedmore Hall Lane        Nos. 1 - 14. (Excluding No. 13)       19         Pedmore Lane        Nos. 1 - 14. (Excluding No. 13)       19         Pedmore Lane        Nos. 1 - 14. (Excluding No. 13)       19         Pedmore Lane        Nos. 1 - 17 consec.       7         The Hollies (1 & 2) "Dolgarth"       19       19         The Roltory Road      <	Hanhume Hill				
Hay Green        Nos. 1 - 17 consec. (Excluding No.13) if         Kingsway        Nos. 35 - 73 : 79 - 137A : 60 - 118 : 12         Lightwoods Road        Nos. 1 - 55 : 2 - 45.       2         Linden Drive        Nos. 1 - 15 consec.       2         Linden Drive        Nos. 1 - 14 consec.       15         Lychgate Avenue        Nos. 1 - 25 consec.       2         Mayrair        Nos. 1 - 23 consec.       2         Mayrair        Nos. 78 - 88.       12         Norfolk Road        Nos. 78 - 88.       12         Norfolk Road        Nos. 78 - 88.       12         Norfolk Road        Nos. 7 - 75.       13         Osmaston Road        Nos. 1 - 14, (Excluding No. 13)       19         Fedmore Hall Lane        Nos. 1 - 14, (Excluding No. 13)       19         Fedmore Lane        Houses on North side, from No. 5 to 2       2         "Cottages, Rosary Cottage, Nabel Cottage       Nos. 18 - 80 : 1 - 27 (Excluding No.13)       19         Fedmore Hall Lane        Nos. 12 - 12.       9       10         Retory Close        Nos					
Kingsway        Nos. $35 - 73 : 79 - 137A : 60 - 118 : 12$ Lightwoods Road        Nos. $1 - 55 : 2 - 46$ .       2         Linden Drive        Nos. $1 - 155 : 2 - 46$ .       2         Linden Drive        Nos. $1 - 11$ consec.       15         Lychgate Avenue        Nos. $1 - 45 : 2 - 56$ plus others.       6         Mayrole Drive        Nos. $1 - 230 \operatorname{arso}$ .       2         Mayrole Drive        Nos. $1 - 230 \operatorname{conseo}$ .       14         Mew Parm Road        Nos. $1 - 230 \operatorname{conseo}$ .       2         Nortolk Road        Nos. $63 - 75$ .       12         Nortolk Road        Nos. $63 - 75$ .       13         Osmaston Road        Nos. $63 - 75$ .       13         Osmaston Road        Nos. $1 - 14$ (Excluding No. 13) ornsea 3       19         Pedmore Court Road        Nos. $1 - 14$ (Excluding No. 13) ornsea 3       19         Pedmore Lane        Nos. $1 - 14$ (Excluding No. 13) ornsea 3       19         Pedmore Mall Lane        Nos. $1 - 12$ "Dolgarth"       19         The Hollies (1 & 2) "Dolgarth"       19       The Hollies (1 & 2) "Dolgarth" <td< td=""><td></td><td></td><td></td><td></td><td></td></td<>					
Lightwoods Road        Nos. 1 - 55 : 2 - 45.       2         Linden Drive        All plots to be developed.       5         Links Drive        Nos. 1 - 11 consec.       13         Lychgate Avenue        Nos. 1 - 25 consec.       13         Malvern Avenue        Nos. 1 - 25 consec.       2         Mayrair        Nos. 1 - 27 consec.       2         Mayrole Drive        Nos. 63 - 90 and "Station Inn".       6         Norton Road        Nos. 63 - 75.       13         Norton Road        Nos. 78 - 88.       12         Norton Road        Nos. 63 - 75.       13         Osmaston Road        Nos. 74 - 88.       12         Pedmore Court Road        Nos. 72 - 14.42       13         Pedmore Lane        Houses on North side, from No. 5 to 2          "Churaton"        Houses Roany Cottage. Mabel Cottage         Priory Road        Nos. 1 - 17 consec.       7         Priory Road        Nos. 1 - 17 consec.       7         Priory Road        Nos. 1 - 19.       122       9					
Lightwoods Road Nos. 1 - 55 : 2 - 46. 2 Links Drive All plots to be developed. 5 Lychgate Avenue Nos. 1 - 11 consec. 13 Lychgate Avenue Nos. 1 - 45 : 2 - 56 plus others 2 (Excluding No. 13) Malvern Avenue Nos. 1 - 39A : 18 - 44 plus others. 6 Mayrole Drive Nos. 1 - 23 consec. 2 Hayrole Drive Nos. 1 - 21 : 2 - 40. 14 New Farm Road Nos. 78 - 88. 12 Norfolk Road Nos. 78 - 88. 12 Norfolk Road Nos. 78 - 88. 12 Pedmore Court Road Nos. 5 - 75. 13 Osmaston Road Nos. 5 - 75. (Scaluding No. 13) Pedmore Court Road Nos. 1 - 14, (Excluding No. 13) consec. 3 Pedmore Lane Nos. 1 - 14, (Excluding No. 13) consec. 3 Pedmore Lane Nos. 1 - 14, (Excluding No. 5 to 2 "Churston" The Hollies (1 & 2) "Dolgarth" 19 The Roctory and flat, Tychhury Cottages, Rosny Cottage, Mabel Cottage Pine Walk Nos. 18 - 80 : 1 - 27 (Excluding No.3) 1 Rectory Road Nos. 18 - 80 : 1 - 27 (Excluding No.3) 1 Rectory Road Nos. 18 - 10 consec. 9 Romsley Road Nos. 18 - 10 consec. 9 Romsley Road Nos. 18 - 19; 10 - 27. (Excluding No.3) 1 Rectory Road Nos. 1 - 19, 19 Nos. 1 - 19, 19 St. Peter's Road Nos. 1 - 19; 10 - 27. (Excluding No.3) 1 Stevens Road Nos. 1 - 19; 2 - 22F. 12 St. Peter's Road Nos. 1 - 19; 2 - 22F. 12 Stevens Road Nos. 1 - 19; 2 - 22F. 12 Stevens Road Nos. 1 - 19; 2 - 22F. 12 Stevens Road Nos. 1 - 19; 2 - 22F. 12 Stevens Road Nos. 1 - 73; 2 - 78 plus others. 2 Swindell Road Nos. 1 - 17; 2 - 78 plus others. 2 Swindell Road Nos. 1 - 17; 2 - 42. 2 Stevens Road Nos. 1 - 17; 2 - 42. 2 Stevens Road Nos. 1 - 10 consec. 7 The Hyde Nos. 1 - 10 consec. 7 The Praklands Nos. 1 - 20 consec. 2 Yuldacore Nos. 1 - 20 consec. 2 Yuldacore Nos. 1 - 20 consec. 2 Yulacore Nos. 1	Aingaway		•••		12
Links Drive        All plots to be developed.       5         Links Drive        Nos. 1 - 11 consec.       15         Lychgate Avenue        Nos. 1 - 45 : 2 - 56 plus others       2         Malvern Avenue        Nos. 1 - 23 consec.       2         Mayfair        Nos. 1 - 21 : 2 - 40.       14         New Farm Road        Nos. 78 - 88.       12         Norfolk Road        Nos. 65 - 75.       15         Osmaston Road        Nos. 6 - 75.       15         Osmaston Road        Nos. 78 - 88.       12         Pedmore Court Road        Nos. 6 - 75.       15         Osmaston Road        Nos. 6 - 75.       15         Pedmore Hall Lane        Nos. 5 - 27       (Excluding No. 13)       19         Fedmore Hall Lane        Houses on North side, from No. 5 to 2       "Curaston"         The Hollies (1 & 2) "Dolgarth"       19       The Hollies (1 & 2) "Dolgarth"       19         Friedmore Hall Lane        Houses on North side, from No. 5 to 2       "Curaston"         Rotory Road        Nos. 1 - 17 consec.       7         P	Tichturada Dead				0
Links Drive        Nos. 1 - 11 consec.       13         Lychgate Avenue        Nos. 1 - 45 : 2 - 56 plus others       2         Malvern Avenue        Nos. 1 - 23 consec.       2         Maypole Drive        Nos. 1 - 23 consec.       2         Maypole Drive        Nos. 1 - 21 : 2 - 40.       14         New Farm Road        Nos. 78 - 88.       12         Nortolk Road        Nos. 76 - 88.       12         Norton Road        Nos. 77 - 75.       13         Osmaston Road        Nos. 1 - 14. (Excluding No. 13) consec.       3         Pedmore Court Road        Nos. 1 - 27 (Excluding No. 13) consec.       19         Fedmore Lane        Nos. 1 - 71 (Excluding No. 15) consec.       17         The Houlies (1 & 2) "Dolgarth"       19       19       19         Fedmore Lane        Nos. 18 - 80 : 1 - 27 (Excluding No.13) 4       19         Rectory Road        Nos. 2 - 12.       10       10         Rectory Road        Nos. 1 - 20 consec.       7         Priory Road        Nos. 1 - 21 consec.       19         Road Hil Avenue					
Lychgate Avenue        Nos. 1 - 45 : 2 - 56 plus others 2 (Excluding No. 13)         Malwern Avenue        Nos. 1 - 39A : 18 - 44 plus others.       6         Mayrole Drive        Nos. 1 - 21 : 2 - 40.       14         New Farm Road        Nos. 58 - 90 and "Station Inn".       6         Norton Road        Nos. 78 - 88.       12         Norton Road        Nos. 1 - 41. (Excluding No. 13)       19         Pedmore Court Road        Nos. 3 - 27 (Excluding No. 13)       19         Pedmore Hall Lane        Nos. 1 - 14. (Excluding No. 13)       19         Pedmore Lane        Houses on North side, from No. 5 to 2       10         "Unreston"        Nos. 1 - 17 consec.       7         Priory Road        Nos. 1 - 10 consec.       7         Priory Road        Nos. 1 - 20 (Excluding No.13)       4         Rectory Road        Nos. 1 - 17 consec.       7         Priory Road        Nos. 1 - 10 consec.       9         Rectory Road        Nos. 1 - 20 (Excluding No.13)       4         Rectory Road        Nos. 1 - 27 (Excluding No.13)       4					5
$\begin{array}{cccccccccccccccccccccccccccccccccccc$					
Malvern Avenue        Nos. 1 - 39A : 18 - 44 plus others.       6         Maypole Drive        Nos. 1 - 23 consec.       2         Maypole Drive        Nos. 1 - 21 : 2 - 40.       14         New Farm Read        Nos. 78 - 88.       12         Norfolk Road        Nos. 78 - 88.       12         Norfolk Road        Nos. 65 - 75.       13         Osmaston Road        All new houses (commencing at Nos.       13         Pedmore Court Road        Nos. 3 - 27 (Excluding No. 13) consec 3       19         Fedmore Hall Lane        Nos. 5 - 27 (Excluding No. 5 to 2       "Cuturston"         The Hollies (1 & 2) "Dolgarth"       19       The Rectory and flat, Hychbury Cottage, Mabel Cottage         Priory Road        Nos. 1 - 10 consec.       7         Priory Road        Nos. 1 - 21 Consec.       9         Rectory Road        Nos. 1 - 21 P: 2 - 22F.       12         St. Peter's Road        Nos. 1 - 17 consec.       12         Roadale May        Nos. 1 - 21 P: 2 - 22F.       12         St. Peter's Road        Nos. 1 - 73 : 2 - 78 plus others.       2	Lychgare Avenue				2
Mayfair        Nos. 1 - 23 consec.       2         Maypole Drive        Nos. 1 - 21 : 2 - 40.       14         New Farm Read        Nos. 58 - 90 and "Station Inn".       6         Norfolk Road        Nos. 78 - 88.       12         Norfolk Road        Nos. 65 - 75.       13         Osmaston Road        All new houses (commencing at Nos.       13         Pedmore Court Road        Nos. 1 - 14. (Excluding No. 13) consec 3       7         Pedmore Hall Lane        Nos. 5 - 27 (Excluding No. 13) consec 3       7         Pedmore Lane        Nos. 5 - 27 (Excluding No. 13) consec 3       7         Pedmore Lane        Nos. 5 - 27 (Excluding No. 5) to 2       "Churston"         The Hollies (1 & 2) "Dolgarth"       19       The Rectory and flat, Tychbury Cottages, Rosary Cottage, Mabel Cottage         Pine Walk        Nos. 1 - 17 consec.       9         Rectory Road        Nos. 1 - 21F : 2 - 22F.       12         Ruthund Place        Nos. 1 - 21F : 2 - 22F.       12         Stevens Road        Nos. 1 - 73 : 2 - 78 plus others.       2         Sterevens Road        Nos. 31	No. 2				,
Maypole Drive        Nos. $1 - 2\hat{1}$ ; $2 - 40.       14         New Farm Road        Nos. 58 - 90 and "Station Inn".       6         Norfolk Road        Nos. 78 - 88.       12         Norton Road        Nos. 63 - 75.       13         Osmaston Road        All new houses (commencing at Nos. 13       27 and 42)         Pedmore Court Road        Nos. 1 - 14. (Excluding No. 13) consec 3       7         Pedmore Hall Lane        Nos. 3 - 27 (Excluding No. 13) consec 3       7         Pedmore Lane        Nos. 3 - 27 (Excluding No. 13) consec 3       9         Pedmore Lane        Houses on North side, from No. 5 to 2       "Cutraton"         The Hollies (1 & 2) "Dolgarth"       19       19       The Rectory and flat, "yothury Cottage, Nabel Cottage         Pine Walk        Nos. 1 - 17 consec.       7         Friory Road        Nos. 2 - 12.       9         Rectory Road        Nos. 1 - 21F : 2 - 22F.       12         Rectory Road        Nos. 1 - 73 : 2 - 78 plus others.       2         Stevens Road        Nos. 1 - 73 consec.       7         The Padock      $					
New Farm Road        Nos. 56 - 90 and "Station Inn".       6         Norton Road        Nos. 78 - 88.       12         Norton Road        Nos. 65 - 75.       13         Osmaston Road        All new houses (commencing at Nos.       13         Pedmore Court Road        Nos. 1 - 14. (Excluding No. 13) consec 3       19         Pedmore Court Road        Nos. 3 - 27 (Excluding No. 13) consec 3       19         Pedmore Hall Lane        Nos. 3 - 27 (Excluding No. 13) consec 3       19         Pedmore Lane        Nos. 3 - 27 (Excluding No. 13) consec 4       19         The Hollies (1 & 2) "Dolgarth"       19       19       19         Pedmore Lane        Houses on North side, from No. 5 to 2       2         "Churston"       The Hollies (1 & 2) "Dolgarth"       19         The Rectory and flat, Wyenbury       Cottages, Rosary Cottage, Mabel Cottage       19         Rectory Road        Nos. 1 - 17 consec.       7         Priory Road        Nos. 22 - 30 plus others       6         Round Hill Avenue        Nos. 1 - 21F : 2 - 22F.       12         Stevens Road        Nos. 1 - 73 : 2 - 78 plus others.		•••			
Norfolk Road        Nos. 78 - 68.       12         Norton Road        Nos. 65 - 75.       13         Osmaston Road        All new houses (commencing at Nos. 13       13         Pedmore Court Road        Nos. 1 - 14. (Excluding No. 13) consec. 3       19         Pedmore Court Road        Nos. 3 - 27 (Excluding No. 13) consec. 3       19         Pedmore Hall Lane        Nos. 3 - 27 (Excluding No. 13) consec. 3       19         Pedmore Lane        Houses on North side, from No. 5 to 2       "Churston"         The Hollies (1 & 2) "Dolgarth"       19         Priory Road        Nos. 1 - 17 consec.       7         Priory Road        Nos. 1 - 17 consec.       7         Priory Road        Nos. 1 - 27 (Excluding No.13) 4         Rectory Road        Nos. 22 - 30 plus others       6         Round Hill Avenue        Nos. 1 - 21F : 2 - 22F.       12         St. Peter's Road        Nos. 1 - 73 : 2 - 76 plus others.       2         Stevens Road        Nos. 1 - 73 : 2 - 76 plus others.       2         Swindell Road        Nos. 1 - 73 : 2 - 76 plus others.       2 <tr< td=""><td></td><td></td><td></td><td></td><td></td></tr<>					
Norton Road        Nos. 63 - 75.       13         Osmaston Road        All new houses (commencing at Nos.       13         Pedmore Court Road        Nos. 1 - 14. (Excluding No. 13) consec 3         Fedmore Hall Lane        Nos. 5 - 27 (Excluding No. 13) consec 3         Fedmore Hall Lane        Nos. 7 - 27 (Excluding No. 13) consec 3         Fedmore Hall Lane        Nos. 7 - 27 (Excluding No. 13) consec 3         Fedmore Lane        Houses on North side, from No. 5 to 2         "Churston"       The Hollies (1 & 2) "Dolgarth" 19         The Hollies (1 & 2) "Dolgarth" 19       The Rectory and flat, Tychbury Cottage, Mabel Cottage         Pine Walk        Nos. 1 - 17 consec.       7         Priory Road        Nos. 2 - 12.       9         Rectory Road        Nos. 2 - 12.       9         Romaley Road        Nos. 1 - 19.       19         Rutland Place        Nos. 1 - 21 E - 22F.       12         St. Peter's Road        Nos. 1 - 17 consec.       7         The Branbles        Nos. 1 - 17 consec.       7         Standhurst Avenue        Nos. 1 - 73 : 2 - 78 plus others.       2					
Osmaston RoadAll new houses (commencing at Nos. 1) 27 and 42)Pedmore Court RoadNos. 1 - 14, (Excluding No. 13) consec 3Pedmore Hall LaneNos. 3 - 27 (Excluding No. 13) 19 Pedmore Hall, Now house and New bungalow.Pedmore LaneHouses on North side, from No. 5 to 2 "Churston"Pine WalkPriory RoadNos. 1 - 17 consec.Priory RoadNos. 1 - 10 consec.Romaley RoadNos. 1 - 10 consec.Pine WalkNos. 1 - 10 consec.Pine WalkNos. 1 - 10 consec.Priory RoadNos. 1 - 19Rectory CloseNos. 1 - 19Romaley RoadNos. 1 - 27 (Excluding No.13) 4Rectory RoadNos. 1 - 19Rutland PlaceNos. 1 - 19Rutland PlaceNos. 1 - 79 : 2 - 22F.St. Feter's RoadNos. 1 - 73 : 2 - 78 plus others.Swindell RoadNos. 1 - 17 consec.The BramblesNos. 1 - 17 consec.The FaddockNos. 1 - 13 consec.The FaddockNos. 1 - 7.The FaddingsNos. 1 - 7.Walton ZriveNos. 1 - 7.Phe FaddockNos. 1 - 7.Phe FaddockNos. 1 - 7.The FaddockNos. 1 - 7.The FaddockNos. 1 - 7.Walton ZriveNos. 1 - 14 consec. <td></td> <td></td> <td></td> <td></td> <td></td>					
Pedmore Court RoadNos. 1 - 14 (Excluding No. 13) consec 3Pedmore Hall LaneNos. 5 - 27 (Excluding No. 13) 19Pedmore Hall, New house and New bungalow.Pedmore LaneHouses on North side, from No. 5 to 2 "Churston"The Hollies (1 & 2) "Dolgarth"19The Hollies (1 & 2) "Dolgarth"19Pine ValkNos. 1 - 17 consec.Prine ValkNos. 1 - 17 consec.Prine ValkNos. 1 - 17 consec.Prine ValkNos. 1 - 10 consec.Prine ValkNos. 1 - 10 consec.Prine ValkNos. 1 - 10 consec.Prine ValkNos. 2 - 12.Protry RoadNos. 2 - 20Romaley RoadNos. 1 - 21F : 2 - 22F.St. Peter's RoadNos. 1 - 79 : 2 - 24.St. Peter's RoadNos. 1 - 79 : 2 - 24.Stevens RoadNos. 1 - 79 : 2 - 54.Swindell RoadNos. 1 - 17 consec.The BramblesNos. 1 - 18 consec.Prine PaddockNos. 1 - 17 consec.The BramblesNos. 1 - 18 consec.Prine BramblesNos. 1 - 18 consec.Prine BramblesNos. 1 - 7.Prine BramblesNos. 1 - 7.Prine PaddockNos. 1 - 7.Prine BranklandsNos. 1 - 7.Prine BranklandsNos. 1 - 7.Prine BranklasNos. 1 - 7.					
Pedmore Court RoadNos. 1 - 14 (Excluding No. 13) consec 3Pedmore Hall LaneNos. 5 - 27 (Excluding No. 13) 19Pedmore Hall LaneNos. 5 - 27 (Excluding No. 13) 19Pedmore Hall LaneNos. 5 - 27 (Excluding No. 5 to 2 "Churston"Pedmore LaneHouses on North side, from No. 5 to 2 "Churston"Pine WalkHouses on North side, from No. 5 to 2 "Churston"Priory RoadNos. 1 - 17 consec.Priory RoadNos. 1 - 17 consec.Romsley RoadNos. 2 - 12.Round Hill AvenueNos. 2 - 12.Round Hill AvenueNos. 1 - 21F : 2 - 22F.St. Peter's RoadNos. 1 - 21F : 2 - 22F.St. Peter's RoadNos. 1 - 73 : 2 - 78 plus others.Standhurst AvenueNos. 1 - 17 consec.Strindell RoadMos. 1 - 17 consecPine PaddockNos. 1 - 12 consecStatemablesNos. 1 - 14 consecPine PaddockNos. 1 - 14 consecThe PaddockNos. 1 - 14 consecYalton DriveNos. 1 - 7Yalton DriveNos. 1 - 7Yalton DriveNos. 1 - 7Yalton DriveNos. 1 - 7Yalton DriveNos. 1 - 7. <t< td=""><td>Osmaston Road</td><td></td><td></td><td></td><td>13</td></t<>	Osmaston Road				13
Pedmore Hall LaneNos. $3 - 27$ (Excluding No. 13)19 Fedmore Hall, New house and New bungalow.Pedmore LaneHouses on North side, from No. 5 to2 "Churston"The Hollies (1 & 2) "Dollgarth"19 The Rectory and flat, Tychbury Cottages, Rosary Cottage, Mabel CottagePine ValkNos. 1 - 17 consec.7Priory RoadNos. 1 - 10 consec.9Rectory CloseNos. 2 - 12.9Romsley RoadNos. 2 - 2.9Round Hill AvenueNos. 1 - 21F : 2 - 22F.12St. Peter's RoadNos. 1 - 79 : 2 - 44.2Stovens RoadNos. 1 - 79 : 2 - 54.2Standhurst AvenueNos. 1 - 17 consec.7The HydeNos. 1 - 17 consec.7The BraklandsNos. 23 - 39 : 32 - 54.2Stovens RoadNos. 1 - 17 consec.7The BraklandsNos. 1 - 16 consec.7The HydeNos. 1 - 16 consec.7The HydeNos. 1 - 17 consec.7The BraklandsNos. 1 - 18 consec.1The PaddockNos. 1 - 7.6Willow EndNos. 1 - 7.6Willow EndNos. 1 - 7.7Willow EndNos. 1 - 20 consec.7Willow EndNos. 1 - 20 consec.2Woodland CloseNos. 2 - 28.5<	D. 1				-
Pedmore Hall, New house and New bungalow.Pedmore LaneHouses on North side, from No. 5 to "Churston"The Hollies (1 & 2) "Dolgarth"The Hollies (1 & 2) "Dolgarth"19 The Rectory and flat, Tychbury Cottages, Rosary Cottage, Mabel CottagePine WalkNos. 1 - 17 consec.7Priory RoadNos. 18 - 80 : 1 - 27 (Excluding No.13) 4Rectory CloseNos. 22 - 30 plus others6Romsley RoadNos. 1 - 19.19Rutland PlaceNos. 1 - 79 : 2 - 22F.12St Peter's RoadNos. 1 - 73 : 2 - 78 plus others.2Swindell RoadNos. 1 - 17 consec.7The BramblesNos. 1 - 17 consec.7The BradockNos. 1 - 73 : 2 - 78 plus others.2Swindell RoadNos. 1 - 17 consec.7The HydeNos. 1 - 17 consec.7The HydeNos. 1 - 11 consec.10The FirklandsNos. 1 - 7YildoresNos. 1 - 18 consec.10YildoresNos. 1 - 7YildoresNos. 1 - 14 consec.7YildoresNos. 1 - 18 consec.7YildoresNos. 1 - 18 consec.10The BradlesNos. 1 -					
Pedmore LaneHouses on North side, from No. 5 to "Churston"Pine WalkHouses on North side, from No. 5 to "Churston"Pine WalkNos. 1 - 17 consec.Priory RoadNos. 18 - 80 : 1 - 27 (Excluding No.13) 4Rectory CloseNos. 1 - 10 consec.Panetage RoadNos. 2 - 30 plus othersRomsley RoadNos. 1 - 19.Ronsley RoadNos. 1 - 21F : 2 - 22F.Round Hill AvenueNos. 1 - 79 : 2 - 44.St. Peter's RoadNos. 1 - 79 : 2 - 54.Stevens RoadNos. 1 - 17 consec.The BramblesNos. 1 - 17 consec.The PraddockNos. 1 - 17 consec.The PraddockNos. 1 - 17 consec.The PraddockNos. 1 - 18 consec.The PraddockNos. 1 - 17 consec.The RiddingsNos. 1 - 18 consec.Willow EndNos. 1 - 18 consec.Willow EndNos. 1 - 18 consec.Woodland CloseNos. 1 - 18 consec.Woodland CloseNos. 1 - 10 consec.Woodland CloseNos. 1 - 20 consec.Woodland CloseNos. 1 - 20 consec.Worcester LaneNos. 1 - 28.State LaneNos. 1 - 28.State LaneNos. 1 - 20 consec.2State LaneNos. 1 - 20 consec.2 <t< td=""><td>Pedmore Hall Lane</td><td></td><td></td><td></td><td>19</td></t<>	Pedmore Hall Lane				19
Pedmore LaneHouses on North side, from No. 5 to "Churston"The Hollies (1 & 2) "Dolgarth"19The Rectory and flat, Wychbury Cottages, Rosary Cottage, Mabel CottagePine WalkNos. 1 - 17 consec.7Priory RoadNos. 18 - 80 : 1 - 27 (Excluding No.13) 4Rectory RoadRectory RoadNos. 1 - 10 consec.9Rectory RoadNos. 2 - 12.9Romsley RoadNos. 1 - 19.19Rutland PlaceNos. 1 - 21F : 2 - 22F.12St. Peter's RoadNos. 1 - 79 : 2 - 44.2Storens RoadNos. 1 - 73 : 2 - 78 plus others.2Swindell RoadNos. 1 - 17 consec.7The BramblesNos. 1 - 17 consec.7The BradockNos. 1 - 73 : 2 - 78 plus others.2Swindell RoadNos. 1 - 11 consec.7The BradockNos. 1 - 12 consec.10The FarklandsNos. 1 - 7.6YildocresWalton DriveNos. 1 - 11 consec.7Willow EndNos. 1 - 11 consec.7Nolescote RoadNos. 1 - 11 consec.7Nolescote RoadNos. 1 - 20 consec.2Worester LaneNos. 1 - 20 consec.<					
"Churston" The Hollies (1 & 2) "Dolgarth" 19 The Rectory and flat, Tychbury Cottages, Rosary Cottage, Mabel Cottage Pine Valk Nos. 1 - 17 consec. 7 Priory Road Nos. 18 - 80 : 1 - 27 (Excluding No.13) 4 Rectory Close Nos. 18 - 80 : 1 - 27 (Excluding No.13) 4 Rectory Road Nos. 2 - 12. 9 Romaley Road Nos. 2 - 30 plus others 6 Round Hill Avenue Nos. 1 - 19. 19 Rutland Place Nos. 1 - 21F : 2 - 22F. 12 St. Peter's Road Nos. 31 - 49 : 46 - 90. 2 Standhurst Avenue Nos. 1 - 75 : 2 - 78 plus others. 2 Storens Road Nos. 1 - 75 : 2 - 78 plus others. 2 Swindell Road Nos. 1 - 17 consec. 7 The Hyde Nos. 1 - 17 consec. 7 The Brambles Nos. 1 - 11 consec. 10 The Farklands Nos. 1 - 74 consec. 10 The Farklands Nos. 1 - 75 7 Walton Drive Nos. 1 - 7 6 Walton Drive Nos. 1 - 7 6 Wildecres Nos. 1 - 11 consec. 7 Wildecres Nos. 1 - 11 consec. 7 Wildecres Nos. 1 - 11 consec. 7 Wildecres Nos. 1 - 7 7 Willow End Nos. 1 - 11 consec. 7 Wildecres Nos. 1 - 7 7 Willow End Nos. 1 - 10 Nos. 1 - 11 consec. 7 Woodland Close Nos. 1 - 20 consec. 2 Worcester Lane Nos. 1 - 20 consec. 2 Wynall Lane Nos. 12 - 42. 8				0	
The Hollies $(1 \& 2)$ "Dolgarth" 19 The Rectory and flat, Wychbury Cottages, Rosary Cottage, Mabel Cottage Priory Road Nos. 1 = 17 consec. 7 (Excluding No.13) 4 Rectory Close Nos. 18 - 80 : 1 - 27 (Excluding No.13) 4 Rectory Road Nos. 18 - 80 : 1 - 27 (Excluding No.13) 4 Rectory Road Nos. 2 - 12. 9 Romsley Road Nos. 2 - 12. 9 Rutland Place Nos. 1 - 19. 19 Rutland Place Nos. 1 - 21F : 2 - 22F. 12 St. Peter's Road Nos. 1 - 21F : 2 - 22F. 12 St. Peter's Road Nos. 1 - 79 : 2 - 44. 2 Stevens Road Nos. 1 - 79 : 2 - 54. 2 Teasdale May Nos. 1 - 17 consec. 7 The Hyde Nos. 1 - 17 consec. 10 The Brambles Nos. 1 - 17 consec. 2 The Paddock Nos. 1 - 11 consec. 10 The Farklands Nos. 1 - 75 : - 78 plus others. 2 Walton Drive Nos. 1 - 75 : - 76 : 15 - 35. 17 Willow End Nos. 1 - 11 consec. 7 Nollescote Road Nos. 1 - 11 consec. 7 Nollescote Hall, The Lodge, Yollescote House, Flats 18 1 & 2 Vollescote Hall, The Lodge, Yollescote Hall, The Lodge, Yollescote Hall Nos. 1 - 20 consec. 2 Worcester Lane Nos. 1 - 20 consec. 2 Wynall Lane Nos. 1 - 24. 8	Pedmore Lane				2
The Rectory and flat, Wychbury Cottages, Rosary Cottage, Mabel Cottage Priory Road					
Cottages, Rosary Cottage, Mabel Cottage Pine Valk Nos. 1 - 17 consec. 7 Priory Road Nos. 18 - 80 : 1 - 27 (Excluding No.13) 4 Rectory Close Nos. 1 - 10 consec. 9 Rectory Road Nos. 2 - 12. 9 Romsley Road Nos. 2 - 12. 9 Romsley Road Nos. 2 - 230 plus others 6 Round Hill Avenue Nos. 1 - 19. 19 Rutland Place Nos. 1 - 21F : 2 - 22F. 12 St. Peter's Road Nos. 31 - 49 : 46 - 90. 2 Sandhurst Avenue Nos. 1 - 79 : 2 - 44. 2 Stevens Road Nos. 1 - 73 : 2 - 78 plus others. 2 Swindell Road Nos. 1 - 17 consec. 7 The Brambles Nos. 1 - 17 consec. 7 The Hyde Nos. 1 - 11 consec. 10 The Parklands Nos. 1 - 7 10 The Riddings Nos. 1 - 7 10 Walton Drive Nos. 1 - 7 6 Willow End Nos. 1 - 11 consec. 2 Walton Drive Nos. 1 - 11 consec. 7 Willow End Nos. 1 - 11 consec. 7 Willow End Nos. 1 - 11 consec. 7 Willow End Nos. 1 - 10 Woodland Close Nos. 1 - 10 Woodland Close Nos. 1 - 10 Woodland Close Nos. 1 - 20 consec. 2 Wynall Lane Nos. 12 - 42. 6					19
Pine Walk        Nos. 1 - 17 consec.       7         Priory Road        Nos. 18 - 80 : 1 - 27 (Excluding No.13) 4         Rectory Close        Nos. 1 - 10 consec.       9         Rectory Road        Nos. 2 - 12.       9         Romsley Road        Nos. 22 - 30 plus others       6         Round Hill Avenue        Nos. 1 - 19.       19         Rutland Place        Nos. 31 - 49 : 46 - 90.       2         Standhurst Avenue        Nos. 1 - 79 : 2 - 44.       2         Stevens Road        Nos. 1 - 73 : 2 - 78 plus others.       2         Stevens Road        Nos. 1 - 17 consec.       7         The Brambles        Nos. 1 - 17 consec.       7         The Hyde        Nos. 1 - 34 consec.       10         The Friklands        Nos. 1 - 34 consec.       10         The Riddings        Nos. 1 - 7.       6         Walton Drive        Nos. 1 - 11 consec.       2         Walton Drive        Nos. 1 - 18 consec.       7         Willow End        Nos. 1 - 11 consec.       7					
Friory RoadNos. $18 - 80 : 1 - 27$ (Excluding No.13) 4Rectory CloseNos. $1 - 10$ consec.9Rectory RoadNos. $2 - 12$ .9Romaley RoadNos. $22 - 30$ plus others6Round Hill AvenueNos. $1 - 19$ .19Rutland PlaceNos. $1 - 19$ .12St. Feter's RoadNos. $31 - 49 : 46 - 90$ .2Sandhurst AvenueNos. $1 - 79 : 2 - 44$ .2Stevens RoadNos. $1 - 73 : 2 - 78$ plus others.2Swindell RoadNos. $1 - 73 : 2 - 78$ plus others.2Swindell RoadNos. $1 - 73 : 2 - 54$ .2Teasdale 'NayAll houses18The BramblesNos. $1 - 11$ consec.7The HydeNos. $1 - 11$ consec.10The FarklandsNos. $1 - 7$ .6WildoresNos. $1 - 18$ consec.10The RiddingsNos. $1 - 7$ .6WildoresNos. $1 - 11$ consec.7WildoresNos. $1 - 7$ .7Willow EndNos. $1 - 11$ consec.7Wollescote RoadNos. $1 - 20$ consec.7Wollescote RoadNos. $1 - 20$ consec.7Wollescote RoadNos. $1 - 20$ consec.2Worcester LaneNos. $1 - 20$ consec.2Worcester LaneNos. $2 - 28$	Disc. 17.31.				,e ,
Rectory Close        Nos. 1 = 10 consec.       9         Rectory Road        Nos. 2 = 12.       9         Romsley Road        Nos. 22 = 30 plus others       6         Round Hill Avenue        Nos. 1 = 19.       19         Rutland Place        Nos. 1 = 21F : 2 = 22F.       12         St. Feter's Road        Nos. 1 = 79 : 2 = 44.       2         Standhurst Avenue        Nos. 1 = 73 : 2 = 78 plus others.       2         Stevens Road        Nos. 1 = 17 consec.       7         Teaadale 'Nay        All houses       18         The Brambles        Nos. 1 = 17 consec.       7         The Hyde        Nos. 1 = 14 consec.       2         Wildores        Nos. 1 = 7.       6         Wildores        Nos. 1 = 7.       6         Wildores        Nos. 1 = 7.       7         Wildores        Nos. 1 = 7.       7         Woota        Nos. 1 = 7.       6         Wildores        Nos. 1 = 7.       7         Willow End         N					:
Rectory Road        Nos. 2 - 12.       9         Romsley Road        Nos. 22 - 30 plus others       6         Round Hill Avenue        Nos. 1 - 19.       19         Rutland Place        Nos. 1 - 21F : 2 - 22F.       12         St. Peter's Road        Nos. 31 - 49 : 46 - 90.       2         Sandhurst Avenue        Nos. 1 - 79 : 2 - 44.       2         Stevens Road        Nos. 23 - 39 : 32 - 54.       2         Teasdale Nay        Nos. 1 - 17 consec.       7         The Brambles        Nos. 1 - 17 consec.       7         The Hyde        Nos. 1 - 14 consec.       2         The Hyde        Nos. 1 - 14 consec.       10         The Paddock        Nos. 1 - 34 consec.       10         The Riddings        Nos. 1 - 7.       6         Wildacres        Nos. 1 - 11 consec.       7         Wildacres        Nos. 1 - 11 consec.       7         Willow End        Nos. 1 - 11 consec.       7         Wollescote Road        Nos. 1 - 20 consec.       7         Wollesc					
Round Hill Avenue        Nos. $1 - 19$ .       19         Rutland Place        Nos. $1 - 21F : 2 - 22F$ .       12         St. Peter's Road        Nos. $31 - 49 : 46 - 90$ .       2         Sandhurst Avenue        Nos. $1 - 79 : 2 - 44$ .       2         Stevens Road        Nos. $1 - 73 : 2 - 78$ plus others.       2         Swindell Road        Nos. $1 - 73 : 2 - 78$ plus others.       2         Swindell Road        Nos. $1 - 73 : 2 - 78$ plus others.       2         Swindell Road        Nos. $1 - 73 : 2 - 78$ plus others.       2         Teasdale Way        All houses       18         The Brambles        Nos. $1 - 17$ consec.       7         The Hyde        Nos. $1 - 11$ consec.       2         The Paddock        Nos. $1 - 7$ .       6         Walton Drive        Nos. $1 - 7$ .       6         Wildacres        Nos. $1 - 7$ .       6         Wildacres        Nos. $1 - 7$ .       7         Willow End        Nos. $1 - 11$ consec.       7         Wollescote Road        Nos. $1 - 20$ consec.					9
Round Hill Avenue        Nos. $1 - 19$ .       19         Rutland Place        Nos. $1 - 21F : 2 - 22F$ .       12         St. Peter's Road        Nos. $31 - 49 : 46 - 90$ .       2         Sandhurst Avenue        Nos. $1 - 79 : 2 - 44$ .       2         Stevens Road        Nos. $1 - 73 : 2 - 78$ plus others.       2         Swindell Road        Nos. $1 - 73 : 2 - 78$ plus others.       2         Swindell Road        Nos. $1 - 73 : 2 - 78$ plus others.       2         Swindell Road        Nos. $1 - 73 : 2 - 78$ plus others.       2         Teasdale Way        All houses       18         The Brambles        Nos. $1 - 17$ consec.       7         The Hyde        Nos. $1 - 11$ consec.       2         The Paddock        Nos. $1 - 7$ .       6         Walton Drive        Nos. $1 - 7$ .       6         Wildacres        Nos. $1 - 7$ .       6         Wildacres        Nos. $1 - 7$ .       7         Willow End        Nos. $1 - 11$ consec.       7         Wollescote Road        Nos. $1 - 20$ consec.					6
Rutland Flace        Nos. $1 - 21F : 2 - 22F$ .       12         St. Peter's Road        Nos. $31 - 49 : 46 - 90$ .       2         Sandhurst Avenue        Nos. $1 - 79 : 2 - 44$ .       2         Stevens Road        Nos. $1 - 73 : 2 - 78$ plus others.       2         Swindell Road        Nos. $1 - 73 : 2 - 78$ plus others.       2         Teasdale Way        All houses       18         The Brambles        Nos. $1 - 17$ consec.       7         The Hyde        Nos. $1 - 11$ consec.       7         The Hyde        Nos. $1 - 34$ consec.       10         The Paddock        Nos. $1 - 7.$ 6         The Riddings        Nos. $1 - 7.$ 6         Wildacres        Nos. $1 - 7.$ 6         Wildacres        Nos. $1 - 7.$ 7         Wildacres        Nos. $1 - 7.$ 7         Willow End        Nos. $1 - 7.$ 7         Wollescote Road        Nos. $1 - 7.$ 7         Wollescote Road        Nos. $1 - 20$ consec.       7         Woco					
St. Peter's Road        Nos. $31 - 49 : 46 - 90.$ 2         Sandhurst Avenue        Nos. $1 - 79 : 2 - 44.$ 2         Stevens Road        Nos. $1 - 73 : 2 - 78$ plus others.       2         Swindell Road        Nos. $23 - 39 : 32 - 54.$ 2         Teasdale May        All houses       18         The Brambles        Nos. $1 - 17$ consec.       7         The Hyde        Nos. $1 - 17$ consec.       7         The Paddock        Nos. $1 - 11$ consec.       2         The Paddock        Nos. $1 - 34$ consec.       10         The Paddock        Nos. $1 - 34$ consec.       10         The Riddings        Nos. $1 - 34$ consec.       10         The Riddings        Nos. $1 - 7.$ 6         Walton Drive        Nos. $1 - 7.$ 6         Willow End        Nos. $1 - 11$ consec.       7         Wollescote Road        Nos. $1 - 10$ consec.       7         Wollescote Road        Nos. $1 - 20$ consec.       7         Woodland Close        Nos. $1 - 20$ consec.					
Sandhurst Avenue        Nos. $1 - 79 : 2 - 44$ .       2         Stevens Road        Nos. $1 - 73 : 2 - 78$ plus others.       2         Swindell Road        Nos. $23 - 39 : 32 - 54$ .       2         Teasdale May        All houses       18         The Brambles        Nos. $1 - 17$ consec.       7         The Brambles        Nos. $1 - 17$ consec.       7         The Paddock        Nos. $1 - 11$ consec.       2         The Paddock        Nos. $1 - 34$ consec.       10         The Paddock        Nos. $1 - 7$ .       6         Walton Drive        Nos. $1 - 7$ .       6         Wildacres        Nos. $1 - 7$ .       6         Wildacres        Nos. $1 - 7$ .       6         Willow End        Nos. $1 - 11$ consec.       7         Wollescote Road        Nos. $1 - 11$ consec.       7         Wollescote Road        Nos. $1 - 10$ consec.       7         Wollescote Road        Nos. $1 - 20$ consec.       2         Worcester Lane        Nos. $2 - 28$ .       5         <					
Stevens RoadNos. $1 - 73 : 2 - 78$ plus others.2Swindell RoadNos. $23 - 39 : 32 - 54$ .2Teasdale WayAll houses18The BramblesNos. $1 - 17$ consec.7The HydeNos. $1 - 17$ consec.7The HydeNos. $1 - 11$ consec.10The PaddockNos. $1 - 34$ consec.10The RiddingsNos. $1 - 34$ consec.10The RiddingsNos. $1 - 7.$ 6WildacresNos. $1 - 7.$ 6WildacresNos. $1 - 7.$ 6WildacresNos. $1 - 7.$ 7WildacresNos. $1 - 7.$ 7Willow EndNos. $1 - 11$ consec.7Wollescote RoadNos. $1 - 11$ consec.7Wollescote RoadNos. $1 - 14$ .7Worcester LaneNos. $1 - 20$ consec.2Wynall LaneNos. $1 - 20$ 6					
Swindell Road        Nos. 23 - 39 : 32 - 54.       2         Teasdale May        All houses       18         The Brambles        Nos. 1 - 17 consec.       7         The Hyde        Nos. 1 - 11 consec.       2         The Paddock        Nos. 1 - 11 consec.       10         The Paddock        Nos. 1 - 34 consec.       10         The Riddings        Nos. 1 - 7.       6         Walton Drive        Nos. 1 - 7.       6         Wildacres        Nos. 1 - 11 consec.       7         Wildacres        Nos. 1 - 7.       6         Willow End        Nos. 1 - 11 consec.       7         Wollescote Road        Nos. 1 - 11 consec.       7         Wollescote Road        Nos. 1 - 11 consec.       7         Wollescote Road        Nos. 1 - 44.       7         Wollescote Road        Nos. 1 - 20 consec.       2         Worcester Lane        Nos. 1 - 20 consec.       2         Worcester Lane        Nos. 1 - 20 consec.       5         Wynall Lane					2
Teasdale May        All houses       18         The Brambles        Nos. 1 - 17 consec.       7         The Hyde        Nos. 1 - 11 consec.       2         The Paddock        Nos. 2 - 8 consec.       10         The Paddock        Nos. 1 - 34 consec.       10         The Paddock        Nos. 1 - 34 consec.       10         The Riddings        Nos. 1 - 34 consec.       10         Walton Drive        Nos. 1 - 7.       6         Walton Drive        Nos. 1 - 7.       6         Wildacres        Nos. 1 - 11 consec.       7         Willow End        Nos. 1 - 11 consec.       7         Wollescote Road        Nos. 10 - 44.       7         Flats 1 - 4 Wollescote House, Flats       18       1 & 2 Wollescote Hall, The Lodge, Wollescote Hall, The Lodge, Wollescote Hall       7         Woodland Close        Nos. 2 - 28.       5         Wynall Lane        Nog. 12 - 42.       8					
The Brambles        Nos. 1 - 17 consec.       7         The Hyde        Nos. 1 - 11 consec.       2         The Paddock        Nos. 2 - 8 consec.       10         The Paddock        Nos. 1 - 34 consec.       10         The Riddings        Nos. 1 - 34 consec.       10         The Riddings        Nos. 1 - 34 consec.       10         Walton Drive        Nos. 1 - 7.       6         Wildacres        Nos. 1 - 7.       6         Willow End        Nos. 1 - 11 consec.       7         Willow End        Nos. 1 - 11 consec.       7         Wollescote Road        Nos. 1 - 44.       7         Wollescote Road        Nos. 1 - 20 consec.       2         Woodland Close        Nos. 1 - 20 consec.       2         Worcester Lane        Nos. 2 - 28.       5         Wynall Lane        Nog. 12 - 42.       8					
The Hyde        Nos. 1 - 11 consec.       2         The Paddock        Nos. 2 - 8 consec.       10         The Farklands        Nos. 1 - 34 consec.       10         The Riddings        Nos. 1 - 34 consec.       1         Walton Drive        Nos. 1 - 18 consec.       2         Walton Drive        Nos. 2 - 18 : 58 - 66 : 15 - 35.       17         Wildacres        Nos. 1 - 11 consec.       7         Willow End        Nos. 1 - 11 consec.       7         Wollescote Road        Nos. 1 - 4 Wollescote House, Flats       18         Vollescote Road        Nos. 1 - 20 consec.       2         Worcester Lane        Nos. 2 - 28.       5         Wynall Lane        Nog. 12 - 42.       8					
The Paddock        Nos. 2 - 8 consec.       10         The Farklands        Nos. 1 - 34 consec.       1         The Riddings        Nos. 1 - 34 consec.       2         Walton Drive        Nos. 1 - 7.       6         Wildacres        Nos. 2 - 18 : 58 - 66 : 15 - 35.       17         Willow End        Nos. 1 - 11 consec.       7         Wollescote Road        Nos. 1 - 44.       7         Flats 1- 4 Wollescote House, Flats       18       1 & 2 Wollescote House, Flats       18         Woodland Close        Nos. 1 - 20 consec.       2         Worcester Lane        Nos. 2 - 28.       5         Wynall Lane        Nog. 12 - 42.       8					2
The Farklands        Nos. 1 - 34 consec.       1         The Riddings        Nos. 1 - 18 consec.       2         Walton Drive        Nos. 1 - 7.       6         Wildacres        Nos. 2 - 18 : 58 - 66 : 15 - 35.       17         Willow End        Nos. 1 - 11 consec.       7         Wollescote Road        Nos. 10 - 44.       7         Flats 1 - 4 Wollescote House, Flats       18       1 & 2 Wollescote Hall, The Lodge, Wollescote Hall       7         Woodland Close        Nos. 1 - 20 consec.       2         Worcester Lane        Nos. 2 - 28.       5         Wynall Lane        Nog. 12 - 42.       8					
The Riddings        Nos. 1 - 18 consec.       2         Walton Drive        Nos. 1 - 7.       6         Wildacres        Nos. 2 - 18 : 58 - 66 : 15 - 35.       17         Willow End        Nos. 1 - 11 consec.       7         Wollescote Road        Nos. 10 - 44.       7         Wollescote Hall        Yollescote Hall, The Lodge, Wollescote Hall, The Lodge, Wollescote Hall       7         Worcester Lane        Nos. 2 - 28.       5         Wynall Lane        Nog. 12 - 42.       8					
Walton Drive        Nos. 1 - 7.       6         Wildacres        Nos. 2 - 18 : 58 - 66 : 15 - 35.       17         Willow End        Nos. 1 - 11 consec.       7         Wollescote Road        Nos. 10 - 44.       7         Flats 1 - 4 Wollescote House, Flats       18       1 & 2 Wollescote Hall, The Lodge, Wollescote Hall       7         Woodland Close        Nos. 1 - 20 consec.       2         Worcester Lane        Nos. 2 - 28.       5         Wynall Lane        Nog. 12 - 42.       8					
Wildacres        Nos. 2 - 18 : 58 - 66 : 15 - 35.       17         Willow End        Nos. 1 - 11 consec.       7         Wollescote Road        Nos. 10 - 44.       7         Flats 1- 4 Wollescote House, Flats       18       1 & 2 Wollescote Hall, The Lodge, Wollescote Hall       7         Woodland Close        Nos. 1 - 20 consec.       2         Worcester Lane        Nos. 2 - 28.       5         Wynall Lane        Nog. 12 - 42.       8					
Willow EndNos. 1 - 11 consec.7Wollescote RoadNos. 10 - 44.7Flats 1- 4 Wollescote House, Flats181 & 2 Wollescote Hall, The Lodge, Wollescote Hall7Woodland CloseNos. 1 - 20 consec.2Worcester LaneNos. 2 - 28.5Wynall LaneNog. 12 - 42.8					17
Wollescote RoadNos. 10 - 44.7Flats 1- 4 Wollescote House, Flats181 & 2 Wollescote Hall, The Lodge, Wollescote Hall18Woodland CloseNos. 1 - 20 consec.2Worcester LaneNos. 2 - 28.5Wynall LaneNog. 12 - 42.8			1.1		7
Flats 1- 4 Wollescote House, Flats       18         1 & 2 Wollescote Hall, The Lodge,       Wollescote Hall         Woodland Close        Nos. 1 - 20 consec.       2         Worcester Lane        Nos. 2 - 28.       5         Wynall Lane        Nog. 12 - 42.       8					7
1 & 2 Wollescote Hall, The Lodge, Wollescote Hall         Woodland Close       Nos. 1 - 20 consec.       2         Worcester Lane       Nos. 2 - 28.       5         Wynall Lane       Nog. 12 - 42.       8					
Woodland CloseNos. 1 - 20 consec.2Worcester LaneNos. 2 - 28.5Wynall LaneNog. 12 - 42.8					
Woodland Close          Nos. 1 - 20 consec.         2           Worcester Lane          Nos. 2 - 28.         5           Wynall Lane          Nog. 12 - 42.         8					
Wynarr rang 100. 12 42.	Woodland Close				2
Wynarr rang 100. 12 42.					5
				Nos. 12 - 42.	8
				- 57 -	

		. 4000Y	a Control Agent
			Laghtrenda Book

## MEASUREMENT OF AIR FOLLUTION

The Department continued to take measurements of pollution firstly by means of a standard Deposit Gauge, Daily Smoke Recorder and four Lead Peroxide Candles for the measurement of Sulphur Dioxide. In June, 1963 it was decided to discontinue the Lead Peroxide Candles and continue with the Daily Volumetric Sulphur Dioxide Titration Method. Unfortunately, we have only one piece of apparatus to do this which is situated at Lye Clinic.

The results for the twelve months in the Deposit Gauge were as follows:- (expressed as tons per sq. mile)

Month	Total Undissolved	Total Dissolved	Total
	Matter	Matter	
January	3.08	8.82	11.90
February	10.77	5.07	15.84
March	11.93	9.14	21.07
April	10.90	5.30	16.20
May	14.24	4.80	19.04
June	12.59	5.99	18.58
July	5.14	2.72	7.86
August	11.07	5.37	16.44
September and Oct	ober 12.25	6.75	19.00
November	5.70	5.83	11.53
December	5.63	3.41	9.04

Lead Peroxide Method of Measurement for S.O.2

in mg/day collected by 100 sq. cm. of Batoh A FBO2

Lye Clinic	Kingsway	Birmingham Street Depot	Council House
3.67	5.09	3.22	3.50
3.13	2.48	2.66	2.71
0.39	0.92	0.83	0.95
2.39	1.13	1.13	1.31
0.79	0.48	0.71	0.63
0.71	0.68	0.74	0.70

The daily smoke filter is situated at Lye Clinic where a known quantity of air is drawn through a filter during each period of 24 hours. The deposit is measured in microgrammes per cubic metre by assessing the density of the resultant stain using photo-electric methods of comparison.

### NOISE ABATEMENT ACT, 1960

Thirty seven visits were made during the year in respect of two complaints, both being caused by factories which are situated in residential areas which have been in their present position for many years. We have in the Borough about fifty such premises which have automatically attained planning permission but all could be the subject of a noise complaint. One of the complaints mentioned above arose from the factory changing hands and altering the process from light forging to fairly heavy steel fabrications with a considerable rise in the sound levels. Steps were immediately taken to try to isolate certain sections of the work and to provide some form of insulation but with only a small amount of success. It was ultimately decided that the best recourse would be the service of 'Discontinuance' Notices and negotiations are at the moment taking place with this in mind. The other complaint was in respect of a Forging and Stamping Works to which problem, at the present level of knowledge, there appears to be very little answer.

With a legacy of industrial development which took place side by side with housing, complaints are bound to arise from time to time, but Flanning and Redevelopment will no doubt eventually prove a great benefit but much will have to be done to procure proper planning inside the factories where very little is done at the moment. More concern must be given by Managements to the elimination of unnecessary noise in the factory.

It would appear that much greater care will have to be taken in planning, and "prior approval". The Public Health Inspector will not then be faced with a "fait accompli" industrial noise source which could have been solved in the planning stage.



Year, 1963

# FACTORIES ACTS, 1937 to 1961

## PART 1 of the Act

		Nun	aber of	
Fremises	Number on Register	Inspections	Written Notices	Occupiers Prosecuted
(1)	(2)	(3)	(4)	(5)
<ul> <li>(1) Factories in which Sections, 1, 2, 3, 4 and 6 are to be enforced by Local</li> </ul>				
Authority	11	5	-	-
<ul> <li>(2) Factories not included in         <ul> <li>(1) in which Section 7</li> <li>is enforced by the Local Authority</li> </ul> </li> </ul>	270	37	2	-
(3) Other premises in which Section 7 is enforced by the Local Authority (excluding out-workers' premises)	-	-	-	-
TOTALS	281	42	2	-

# CASES IN WHICH DEPECTS WERE FOUND

	No. of	cases in w were fo		ects	Number of
Particulars	Found	Remedied	Refer To H.M. Insp- ector	By H.M. Insp- ector	cases in which prosecutions were instituted
(1)	(2)	(3)	(4)	(5)	(6)
Want of cleanliness (S.1)	-	-	-	-	-
Overcrowding (S.2) Unreasonable	-	-	-	-	-
temperature (S.3) Inadequate ventilation	-	-	-	-	-
(S.4) Ineffective	-	-	-	-	-
drainage of floors (S.6) Sanitary	-	-	-	-	-
conveniences (S.7) (a) Insufficient (b) Unsuitable or	-	-	-	-	
(c) Not separate	1	1	-	1	-
for sexes Other offences against the Act (not	-	-	-	-	-
including offences relating to Outwork)	-	-	-	-	-
TOTALS	1	1	-	1	-

FACTORIES ACTS, 1937 to 1961

Fart V111 of the Act

### OUTWORK

# (Sections 110 and 111)

	Se	ction 110		S	ection 111	
Nature of Work	No. of out- workers in August list required by Sectin 110(1)(c)	in sending lists to the	No. of prosecu- tions for failure to supply lists	in	Notices served	Prosecu- tions
(1)	(2)	(3)	(4)	(5)	(6)	(7)
Wearing )Making apparel ) etc.	5	-	-	-	-	-
TOTALS	5	-	-	-	-	-

(Note: No other classes of work were involved).

Fublic Health Department, Council House, Stourbridge.

